

Road Needs Study Report - 2019

The Township of Zorra

D.M. Wills Project No.19-4698

D.M. Wills Associates Limited

PARTNERS IN ENGINEERING Peterborough

September 2019 Prepared for The Township of Zorra



Executive Summary

The Township of Zorra (Township) retained the services of D.M. Wills Associates (Wills) to undertake a review of the Township's existing road network, and assess its physical condition as well as confirm various road attributes. Data collected during the field review was used to develop a prioritized listing of the road network needs, the results of which are documented in this report.

The Township's road infrastructure system spans a total of 474 km primarily within a rural setting, with small areas of urban and semi-urban development. The road network includes surfaces ranging from gravel to hot mix pavement (asphalt). The Township has approximately 344 km of gravel roads, 8 km of surface treated roads (low class bituminous (LCB) and intermediate class bituminous (ICB)), and 123 km of hot mix asphalt paved roads (high class bituminous (HCB)).

Two (2) primary indicators of the relative health of a road are the structural adequacy and surface condition ratings. The current average structural adequacy rating for the Township's road network is 14.8/20. The current average surface condition rating for the Township's road network is 7.7/10.

4% (~18 km) of the road network has a Structural "NOW" need, 4% (~20 km) has a Structural "1-5" year need, and 6% (~26 km) of the road network has a Structural "6-10" year need.

It should be noted that a structural "NOW" need does not explicitly mean that work must be undertaken on the road immediately (although this may be so in some cases). A structural "NOW" need means that a significant portion of the road is showing distress and requires significant intervention i.e. reconstruction or major rehabilitation to renew its service life. A structural "1-5" year need is expected to become a "NOW" need in the next five years, and a "6-10" year need is expected to become a "NOW" need in the next 10 years should no intervention treatments take place.

Preservation Management

In addition to addressing currently deficient roads (i.e. capital reconstruction), a dedicated preservation management approach is required, <u>and perhaps even more</u> <u>important</u>, to "keep the good roads good"; the fundamental principle being that it costs much less to maintain a good road than it does to let it fail and then reconstruct it, from a life cycle cost perspective. Ultimately, the goal of preservation management is to extend the useful life of a road and road network, maximizing the Township's investment over the road life-cycle.

Roads with a structural adequacy of 12/20 or greater are included as candidates for potential resurfacing. Preliminary recommendations and prioritization for road resurfacing are based on condition rating and traffic demands on each road section, as per the Inventory Manual. A road with higher traffic volumes and fair structural



adequacy is given priority over a road with moderate traffic and good structural adequacy score, in an attempt to intervene and extend the life of the road before it deteriorates to a level that can no longer be resurfaced (i.e. more expensive reconstruction is required). Specific resurfacing treatment recommendations must be assessed through further field investigation and detail design effort, prior to selecting and implementing the resurfacing strategy.

Based on typical degradation rates for gravel roads, surface treatment, and hot mix, a resurfacing program and related budget is recommended as follows:

Hot Mix Paved Roads:

- 122.7 km of paved roads (HCB).
- Degradation rate 0.25 / year (rating drops from 10 to 5, over a 20-year period).
- Annual resurfacing 6.1 km / year.
- Annual budget \$1,732,400: (6.1 km / year x \$142,000 / In RMP1 x 2 lanes).

Surface Treated Roads:

- 7.8 km of surface treated roads (LCB & ICB).
- Degradation rate 0.625 / year (rating drops from 10 to 5, over a 7-year period).
- Annual resurfacing 1.1 km / year.
- Annual budget \$26,950 (1.1 km / year x \$25,000 / km ST1).

Gravel roads require regular maintenance. Maintenance includes regular grading and reapplication of new gravel. Typically, gravel roads should be resurfaced on a 3 year cycle.

Gravel Roads:

- 343.7 km of earth / gravel roads.
- 50 mm gravel every 3 years.
- Annual gravelling of 114.6 km.
- Granular A (\$12,000 / km).
- Annual budget \$1,375,200 (114.6 km / year x \$12,000 G) **.

** Cost based on supply and application of gravel by external forces.

The total resurfacing program, (hot mix, surface treatment and gravel) is estimated at \$3,134,550 per year.

Preservation techniques seal the surface as to prevent water infiltration into the granular base. Route and Seal is used on HCB pavements to seal individual cracks. Slurry Seal /



Microsurfacing is used on LCB and HCB pavements to seal large areas, although wide / active cracks will reflect through the treatment. An annual preservation management budget has been estimated as follows:

Cracksealing

- 6.1 km of paved roads (HCB).
- Assume that cracksealing will be applied, on average, once per resurfacing cycle.
- Annual cracksealing of 6.1 km / year
- Annual budget \$24,400 (6.1 km x \$4,000 / km Cracksealing).

Slurry Seal / Microsurfacing

- 122.3 km of paved roads (HCB).
- 7.8 km of surface treated roads (LCB & ICB).
- Assume that slurry seal / microsurfacing will be applied, on average, once per resurfacing cycle.
- 7.2 km of road to preserve per year (6.1 km HCB and 1.1 km of LCB).
- Annual budget \$146,160 (7.2 km x \$20,000 / km Slurry Sealing / Microsurfacing).

Further to the recommendations above with respect to resurfacing, it is also recommended that regular maintenance in the form of roadside ditch cleanout and clearing be undertaken as a critical component to preservation management in order to extend the useful service life of the existing roads.

Capital Improvements

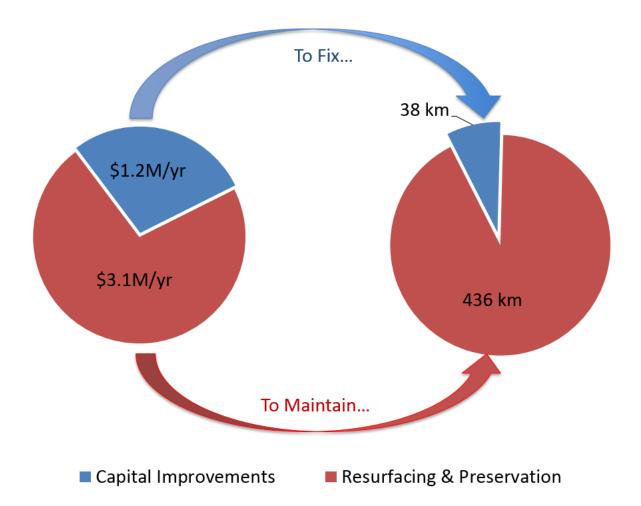
Preliminary recommendations and prioritization for planned capital improvements i.e. reconstruction, have been developed based on the condition rating and traffic demands on each road section, as per the Inventory Manual. Those roads identified as having a "NOW" or 1 - 5 year need have been included in the capital improvement plan for reconstruction.

A total length of 37.9 km of roads were identified as having structural needs in the "NOW," or 1 - 5 year periods. The estimated cost to improve these roads is approximately \$ 11.6 M.

It is important to highlight the network's average structural adequacy score of 14.8/20, as noted previously. A significant portion of the Townships roads are approaching a condition that will require reconstruction, as opposed to less costly resurfacing.



A fully funded 10 year plan following the recommendations in this report includes \$3.1M/year for resurfacing needs and \$11.6M (\$1.2M/year) for the capital needs over ten years. Funding recommendations can be visualized in the graphic below.



Given that 86% of Zorra's Road network has no structural need identified, Wills recommends that priority should be given to resurfacing and preservation over capital needs should funding fall short of ideal levels.

Table of Contents

1.0	Purpo	se, Background and Study Method	.1
1.1	Pur	oose	1
1.2	Bac	ckground	1
1.3	Stud	dy Objectives	1
1.4	Stud	dy Methodology	2
1.	.4.1	Critical Deficiencies	3
2.0	The R	oad System	.6
2.1	Inve	entory and Classification	6
3.0	Road	Needs	.8
3.1	Crit	ical Deficiencies	8
3.2	Prio	rity Ratings of Roads1	0
3.3	Dor	ninant Distress Types 1	0
4.0	Road	s Best Management Practices1	2
4.1	Exa	mple Life Cycle Cost Analysis 1	
4	.1.1	Gravel Roads 1	7
4	.1.2	Surface Treated Roads 1	7
4	.1.3	Asphalt Roads	8
4.2		plication of Preservation Management Approach1	
4.3	HCI	B/LCB to Gravel Considerations	20
5.0	Road	Needs Study Summary Table	20
5.1	Тур	es of Improvements2	20
5	.1.1	Asphalt	20
5	.1.2	Surface Treatment	21
5	.1.3	Gravel	21
5.2	Ber	chmark Construction Costs2	22
6.0	Impro	ovement Plan	22
6.1	Roc	ad Needs2	23
6.2	Anr	nual Resurfacing Program2	27
6.3		servation Management2	
6.4	Roc	ad Maintenance	14
6.5	-	placement Cost	
7.0	Summ	nary4	15

List of Tables

Table 1 – Surface Type by Annual Average Daily Traffic (AADT)	3
Table 2 – Rural Road Surface Width by Annual Average Daily Traffic (AADT)	4
Table 3 – Road System Inventory	7
Table 4 – Preservation Management Approach- Gravel Surface	17
Table 5 – Capital Activities – Gravel Roads	17
Table 6 – Preservation Management Approach – Surface Treated Roads	17
Table 7 – Preservation Management Approach – Rural Asphalt Roads	18
Table 8 – Design Standards for Construction Cost Estimates	22
Table 9 – Township of Zorra Road Needs – Capital Construction Plan	24
Table 10 – Township of Zorra, Resurfacing Priorities	28

List of Figures

Figure 1 – Structural Adequacy Distribution	. 9
Figure 2 – HCB Distress Type Prevalence	11
Figure 3 – Surface Treated Distress Type Prevalence	11
Figure 4 – Typical Service Life of an Asphalt Pavement	12
Figure 5 – Time-Condition Plot for 3 Municipalities	13

Appendix

- Appendix A Unit Price Form
- Appendix B PCI Distress Descriptions



1.0 Purpose, Background and Study Method

1.1 Purpose

The purpose of the 2019 Road Needs Study Report is to update the current road inventory and road condition assessments within the Township of Zorra (Township). Using this information, a prioritized listing of the road network needs is developed. The information derived from the study and documented in this report will provide assistance to the Township for developing and executing a planned road maintenance and improvement program.

The Township retained the services of D.M. Wills Associates (Wills) to undertake a review of the existing road network, and assess its physical condition as well as confirm various attributes. Data collected as a result of the field review is used to develop a prioritized listing of the road network needs, the results of which are documented in this report.

1.2 Background

The Township of Zorra is located in the County of Oxford, east of London and west of Woodstock. The Township is largely rural with some scattered urban / semi-urban developments. Several gravel pits are located within the Township, contributing to high heavy truck volumes.

This Road Needs Study was completed to inventory and document the Township's existing road assets. This current study (2019) utilizes and builds from the road asset information maintained by the Public Works Department in addition to Oxford County GIS information.

1.3 Study Objectives

Based on discussion with Township staff, the following study objectives were identified:

- Provide a current inventory and value of the Township's roads, assess road conditions and needs, and develop a priority listing for construction needs and improvements.
- Provide a prioritized list of capital projects for the Township to invest in.

To ensure compliance with the latest Ministry of Transportation (MTO) guidelines, the inventories were completed in accordance with the most current edition of the Inventory Manual for Municipal Roads.



1.4 Study Methodology

The procedure utilized to complete the study was in accordance with the Ministry of Transportation's Inventory Manual for Municipal Roads (February 1991).

Additionally, field reviews for the purpose of Pavement Condition Index (PCI) were undertaken in accordance with:

- MTO Manual for Condition Rating of Flexible Pavements, SP-024.
- MTO Manual for Condition Rating of Surface-Treated Roads, SP-021.

There are two (2) key observations when using PCI methods: the Ride Condition Rating (RCR), and the Distress Manifestation Index (DMI). RCR is a subjective measurement of how smooth a travelled surface is, rated from 0 to 10, with 10 representing excellent, new surfaces, and 0 representing an extremely rough, impassible road. DMI aggregates various forms of visible pavement distress into a rating from 0 to 10, with 10 representing a new surface and 0 representing a destroyed surface.

RCR and DMI are rated strictly independently. A rough road may have relatively few visible distresses while a fairly smooth road may display many distresses. In general, rough roads display associated visible distresses.

The combined approach facilitates comparing all the Township's roads, as the Inventory Manual prescribes the same rating system regardless of surface type, while also providing detailed descriptions of the types of distress encountered on surfaces as per the PCI ratings. This approach is compliant with O. Reg. 588/17. Wills undertook the field study in July of 2019.

During the field study, a visual assessment of the following road characteristics was documented to assess the current adequacy of the road:

- Platform Width (overall width of road).
- Surface Width (width of pavement surface).
- Shoulder Width.
- Surface Type (gravel, low class bituminous, or high class bituminous).
- Drainage Type (open ditches vs. storm sewers etc.).
- Surface Condition (assigned based on Ride Condition Rating for this Study).
- Maintenance Demand.
- Roadside Environment.
- Capacity.
- Alignment.

1.4.1 Critical Deficiencies

Critical deficiencies represent road characteristics that result in increased maintenance costs or lead to an inadequate level of service. Road sections may be assessed as critically deficient if any one (1) of the following characteristics fall below the minimum tolerable standards defined in the MTO Inventory Manual:

- Surface type
 Insufficient surface type for traffic volumes.
- Surface width
 Insufficient width of the road surface
- Capacity
 Capacity
 Inability of the road to accommodate traffic volumes at peak periods.
- Structural Adequacy Inability of the road base to support vehicular traffic.
- Drainage
 Increased frequency of flooding or excessive
 maintenance effort required to prevent flooding.

Critically deficient roads have generally reached the end of their service life and /or require major work to improve e.g. widening or new surface type. As such, reconstruction is generally required.

<u>Surface Type</u>

The following parameters were used to assess the adequacy of the road surface type. Road sections with traffic volumes (AADT) in excess of the Minimum Tolerable values for Earth and Gravel in **Table 1**, were noted as critically deficient triggering a "NOW" surface type need as per the Inventory Manual Method.

Table 1 – Surface Type by Annual Average Daily Traffic (AADT)

	AADT						
Surface Type	Inventor	y Manual	MTO Bayomont Design and				
	Minimum Tolerable	Design Standard	MTO Pavement Design and Rehabilitation Manual ¹				
Earth (E)	<50	-	-				
Gravel (G)	<400	0-199	0 - 199				
Low Class Bituminous (LCB) / Surface Treatment	-	200-399	200 - 1500				
High Class Bituminous (HCB) / Hot Mix	-	400+	>1500				

Table 1 provides further guidance with respect to surface type from both the InventoryManual as well as the MTO Pavement Design and Rehabilitation Manual.

¹ Ministry of Transportation. Pavement Design and Rehabilitation Manual, Second Edition, 2013, Table 3.3.3 Structural Design Guidelines for Flexible Pavement – Secondary Highways



As detailed in **Table 1**, Gravel surfaces are generally considered acceptable for AADT of less than 200 vehicles but may be tolerable up to 400 AADT. Transition to Surface Treatment should be considered above 200 AADT. Gravel road maintenance costs (resurfacing, grading, dust suppression, etc.) versus surface treatment costs are key considerations.

Low Class Bituminous (LCB) i.e. Surface Treatment may be acceptable for traffic volumes between 200 and 1500 AADT. A transition to a Hot Mix or High Class Bituminous surface from Surface Treatment must be considered on a case by case basis. The following factors require consideration:

- Surface Treatment Maintenance Costs.
- Commercial Vehicle Loading.
- Roadside Environment (Urban, Semi-urban, vs. Rural).
- On-street Parking.
- Adjacent Drainage Infrastructure i.e. curb and gutter, catch basins etc.
- Asphalt Availability/Cost.
- Surface/Platform Width.
- Traffic Volume Growth.
- Sub-base Quality.
- Roadbed Frost Susceptibility.
- Future Resurfacing/Rehabilitation Costs.

Vehicle loading is one of the key considerations for pavement design and ultimately the decision between Hot Mix and Surface Treatment. Roads with high levels of commercial traffic require a more substantial pavement structure. The values noted in **Table 1**, for the "MTO Method" are generally reflective of a highway with 10% commercial vehicles. Roads with AADT in excess of 400 vehicles with a good sub-base and commercial vehicles up to 10% may still perform very well with a Surface Treatment. Existing/past performance of a Surface Treatment can be an excellent indicator when considering the upgrade to Hot Mix.

<u>Surface Width</u>

Surface widths that fall below minimum tolerable standards, as detailed in the MTO Inventory Manual are noted as critically deficient triggering a "NOW" need. The Minimum Tolerable Surface Widths for Rural roads are included in **Table 2**:

		AADT										
	1-49	40-199	200-399	400-999	1000- 1999	2000- 2999	3000- 3999	4000+				
Road Width (m)	5.0	5.5	5.5	6.0	6.0	6.0	6.5	6.5				

Table 2 – Rural Road Surface Width by Annual Average Daily Traffic (AADT)

<u>Capacity</u>

An in-depth traffic capacity analysis was not completed as part of the scope of this Road Needs Study. Decisions with respect to expansion of roads should be made within the context of a Transportation Master Plan or Official Plan for the Township.

However, from a general perspective, a two-lane road can typically provide adequate service up to an AADT of approximately 12,000 vehicles. The functionality of a road from a capacity standpoint is of course dependent upon other factors in combination with volume. Adjacent land uses, number of access points i.e. entrances and side roads etc. also have a significant impact on how the road functions.

A rural road with limited entrances and side roads will have a much greater capacity to flow traffic versus an urban street with many entrances and side road intersections. The AADT of 12,000 can be used as a 'rule of thumb' to trigger further analysis on the road capacity and operation. For the purposes of this study, a detailed capacity analysis was not undertaken as part of the scope of work. All roads were assigned to be adequate from a capacity perspective noting that no road section had an AADT greater than 5000 vehicles.

Structural Adequacy

In cases where road base or structure is showing distress over more than 20% of the length of the road section, a score between 1 and 7 (out of 20) is assessed and the road section is assigned a "NOW" need and considered Critically Deficient per the Inventory Manual. The structural adequacy rating is often the best indicator of the overall road section's health.

It should be noted that a structural "NOW" need does not explicitly mean that work must be undertaken on the road immediately (although this may be so in some cases). A structural "NOW" need means that a significant portion of the road is showing distress of the road bed and requires significant intervention i.e. reconstruction or major rehabilitation to renew it service life. A structural "1-5" year need is expected to become a "NOW" need in the next five years, and a "6-10" year need is expected to become a "NOW" need in the next 10 years.

<u>Drainage</u>

A road section is assessed as a "NOW" need for drainage generally when a road becomes impassible due to water one or more times a year. This information is not readily accessible from inspection. Characteristics such as ditching, water ponding on or around the road, and evidence of past washouts were used to assess road drainage. As such, a road was given a "NOW" need for drainage if there were evident drainage problems that would likely lead to an impassable road during a heavy rain or a rapid snow melt.



2.0 The Road System

2.1 Inventory and Classification

All roads in the Township road system were inventoried according to the methods outlined in the Inventory Manual for Municipal Roads.

The inventory procedure requires that each road in the system be studied as a separate unit. Initially, the road system was divided into sections so that each conformed, as close as possible, to the following requirements:

- Uniform traffic volume.
- Uniform terrain.
- Uniform physical conditions.
- Uniform adjacent land.

Depending on location with respect to the built up areas, roads were classified in a manner generally descriptive of the type of construction as follows:

- Urban Roads with curb and gutter and storm sewer drainage.
- Semi-Urban
 Roads in built up areas (development exceeds 50% of the frontage) without curb and gutter or curb and gutter on one (1) side only.
- Rural Roads with development on less than 50% of the frontage.

Rural roads were further evaluated based on estimated traffic volumes; such as 0 to 50 vehicles per day, 51 to 200, and 201 to 400 etc. For the purpose of this study, traffic volumes were adopted or estimated from traffic counts completed by the Township.

Table 3 summarizes the total road length in kilometres by surface type and roadenvironment as of July, 2019.

The existing road system contains a total of 474 km of roadway, including 344 km of gravel roads, 8 km of surface treated roads (LCB & ICB) and 123 km of HCB (asphalt paved) roads; with all calculations being approximate and rounded to the nearest kilometre.



	Township of Zorra					
Road System in Kilometres						
(As of July 2019)						
Α.	Surface Type	Totals*				
	Gravel (loose Top Gravel)	343				
	Surface Treatment (LCB & ICB)	8				
	Hot Mix Asphalt (HCB)	123				
	Total A	474 km				
В.	Roadside Environment					
(i)	Rural					
	Gravel (loose Top Gravel)	342				
	Surface Treatment (LCB & ICB)	7				
	Hot Mix Asphalt (HCB)	96				
	Total Rural	445 km				
(ii)	Semi-Urban					
	Gravel (loose Top Gravel)	2				
	Surface Treatment (LCB)	<]				
	Hot Mix Asphalt (HCB)	9				
	<u>Total Semi-Urban</u>	12 km				
(iii)	Urban					
	Gravel (loose Top Gravel)	0				
	Surface Treatment (LCB)	0				
	Hot Mix Asphalt (HCB)	17				
	Total Urban	17 km				
	Total B	474 km				

Table 3 – Road System Inventory



3.0 Road Needs

The primary purpose of the study is to develop a list of all roads within the Township ranked according to priority with respect to road needs.

The method of evaluating road needs in terms of type, cost and timing of improvements is identified in the Inventory Manual for Municipal Roads.

It is important to note that budgetary restrictions will often influence the level of upgrades to the road system and therefore it is imperative to maximize the improvements based on availability of funds and needs priority.

3.1 Critical Deficiencies

The inventory of the road system revealed that certain road sections are now deficient or will become deficient during the study period.

As noted previously, critical deficiencies include road characteristics which result in increased maintenance costs and which inevitably lead to an inadequate level of service. A road section is critically deficient if any one of the following characteristics fall below the minimum tolerable standards defined in the Inventory Manual.

•	Surface type	-	Incorrect surface type to suit traffic volumes on the roadway.
•	Surface width	-	Insufficient width of the road surface excluding the shoulders.
•	Capacity	-	Inability of the road to accommodate traffic volumes at peak periods.
•	Structural Adequacy	-	Inability of the road base to support vehicular traffic.
•	Drainage		Increased frequency of flooding or excessive

 Drainage - Increased frequency of flooding or excessive maintenance effort required to prevent flooding.

Of the 474 km of roads inventoried, a total of 99 km were found to be critically deficient in one (1) or more areas. Of the 99 km, approximately 2.8 km represents roads with AADT of less than 50 vehicles. Regardless of condition, roads with AADT of fifty (50) or less are typically assigned as "Adequate" (as per the Ministry protocol) for the purpose of the system adequacy calculation.

The overall system adequacy for the Township's road network, which is based upon the total road kilometres less the identified critically deficient ("NOW" needs) roads, is as follows:

2019 System Adequacy =
$$\frac{474 - (99 - 2.8)}{474} \times 100\% = 80\%$$

The average surface condition rating of all roads is 7.7/10 while the average structural adequacy rating is 14.8/20. This suggests that the typical road has a fair to good riding quality, but just at the point where significant rehabilitation or reconstruction is required.

As required by O. Reg. 588/17, the average unpaved road was in good condition and the average PCI for hard top surfaces in the Township is 78.9.

A review of the structural adequacy distribution of the Township's hard top roads identifies a group of roads, 66 km, that are in very good condition (structural adequacy of 15 and over), and with regular resurfacing and preservative maintenance, should not require reconstruction in the next 10 years. Another cohort of roads, approximately 27 km, are in average condition (Structural Adequacy from 12 to 14). Some of these roads may continue to perform well, but without timely resurfacing and preventative maintenance, many of them are expected to become NOW or 1 – 5 year needs. The remaining 38 km of hard top road network is well distributed over the very poor to poor range (structural adequacy from 4 to 11). Most of these roads will require reconstruction over the next 5 years to fully repair them.

It is therefore recommended that, while the Township endeavors to repair these poor roads as part of its 10-year capital plan, every reasonable effort is made, through preservation management, to prevent the current cohort of fair to very good roads (66 km) from becoming capital reconstruction needs themselves.

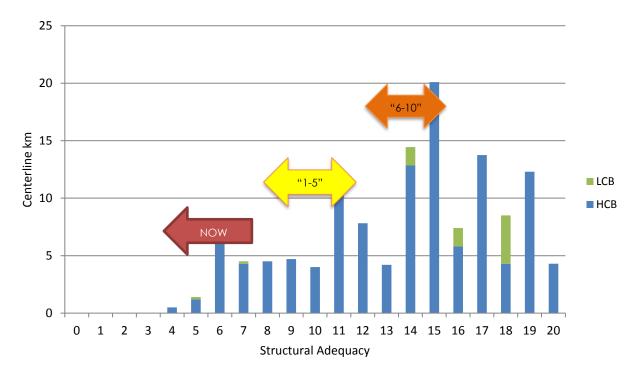


Figure 1 – Structural Adequacy Distribution



3.2 Priority Ratings of Roads

A mathematical empirical formula was used to calculate the priority rating for each road section. The priority rating is a weighted calculation which takes into account the existing traffic volume and overall condition rating of the road.

This priority analysis is an impartial procedure to place the deficiencies in order of relative need. A higher Priority Rating number indicates a relatively greater need for improvement.

The formula takes into account the current traffic volume (AADT), whether it is from actual road counts or estimated road counts and the Condition Rating (CR) of the road at the time of this Road Needs Study Report. The formula is as follows:

Priority Rating = $0.2 \times (100 - CR) \times (AADT + 40)^{0.25}$

In utilizing the above equation Wills identified a priority listing for review with Township staff. It is important to emphasize that the priority rating calculation considers only CR and traffic volumes.

When developing the recommended capital expenditure plan consideration may be given to the remaining useful service life of a road / roadbed with a view to coordinating major reconstruction efforts at / near the end of the road's life. Furthermore, while a priority rating will give a general idea of which roads should be improved before others, it does not prescribe an exact order for road improvements nor does it determine the timing of preservation and rehabilitation work. For example, it may be wise to defer the full reconstruction of a high priority road ("let the bad roads fail") in favour of resurfacing work on a medium priority road ("keep the good roads good").

3.3 Dominant Distress Types

As detailed in **Figure 2**, distortion had the highest effect on PCI rating on the Township's HCB network. Transverse and wheel track cracking were also substantial, with rutting and aggregate loss also responsible for significant penalties to the Township's PCI ratings. Flushing, and rippling and shoving were not observed during inspections.



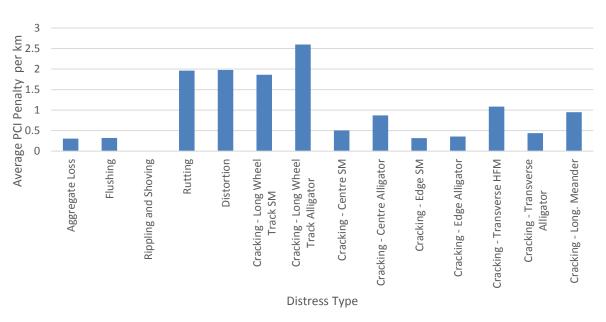


Figure 2 – HCB Distress Type Prevalence

As detailed in **Figure 3** the principal distress type in the Township's LCB roads was also distortion. Other distress types were moderately significant except for flushing, rippling and transverse cracking which had a minor average impact on average PCI ratings for LCB Roads.

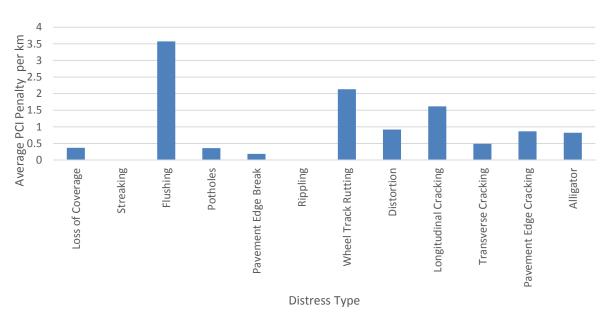


Figure 3 – Surface Treated Distress Type Prevalence

Distress descriptions can be found in **Appendix B**.



4.0 Roads Best Management Practices

The key to managing a pavement / road network is the timing of maintenance and rehabilitation activities. This idea evolves from the fact that a pavement's structural integrity does not fall constantly with time. A pavement generally provides a constant, acceptable condition for the first part of its service life and then begins to deteriorate very rapidly. In many cases, maintenance and rehabilitation measures are not taken until structural failure or noticeable changes in ride quality become apparent. This is the "fix it once it is already broken" approach.

The unfortunate consequence of this decision is that maintenance and rehabilitation becomes exponentially more expensive over the life of the pavement and is often overlooked until the pavement condition reaches a severe state of distress. There is opportunity for substantial cost savings when intervention is made before the pavement becomes severely compromised; i.e. "fix it before it breaks". **Figure 3** illustrates the underlying principle in support of a preservation management approach to pavement infrastructure. The principle also has application to each of the classes of roads maintained by the Township. Significant cost savings will result from proactive intervention rather than simply waiting as long as possible before performing maintenance.

Examples of approach to roads management with their associated cost implications over the lifecycle of a road are set out below in **Figure 4** and are provided as an illustration of the benefit of a "preservation management approach".

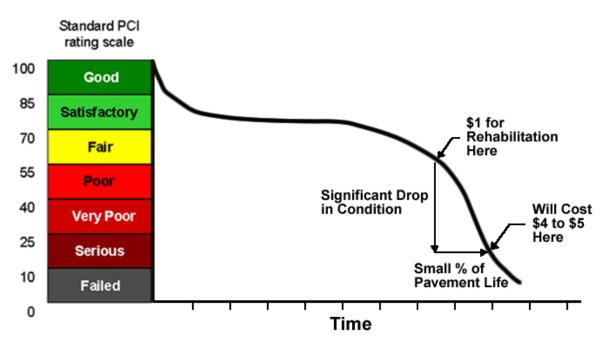


Figure 4 – Typical Service Life of an Asphalt Pavement



4.1 Example Life Cycle Cost Analysis

The following life cycle costs analysis compares three (3) different municipalities Municipality 1, Municipality 2 and Municipality 3; each with three (3) distinct approaches to pavement management. For this analysis we will assume each of the three (3) municipalities has 7000 m² of pavement, i.e. 1 km of asphalt paved road that is 7 m wide. In each scenario, the road is assumed to have been constructed in 2013 and will operate under normal traffic loading.

The Life Cycle Cost Analysis (LCCA) assumes no user costs. The LCCA uses a discount rate of 2.5% / year.

The LCCA shows the three (3) different municipalities and tracks their pavement management decisions and related condition over the specified time period. <u>Municipality 1</u> represents decisions made based on strategic preventive maintenance and rehabilitation (M&R), <u>Municipality 2</u> represents decisions based on no preventive M&R and <u>Municipality 3</u> represents decisions based on resurfacing only.

Figure 5 below illustrates a time-pavement condition plot for each municipality.

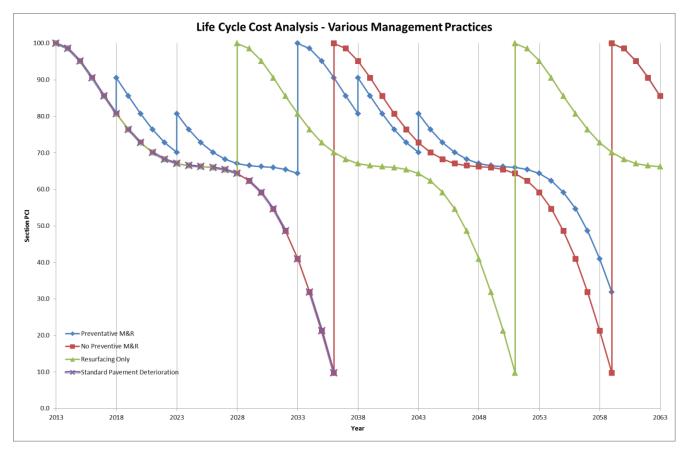


Figure 5 – Time-Condition Plot for 3 Municipalities

			Prev	ventive M&R						
Year	Age	Treatment	Δ PCI	PCIq	Quantity	Unit	Unit Cost	Total Cost	Present Worth	
		Annual Ditching/Clearing								
2018	5	Localized Preventive - Rout and Seal	81-90	Satisfactory-Good	1000	m	\$1.50	\$1,500.00	\$1,325.78	
2023	10	Global Preventive - Slurry Seal	70-81	Satisfactory-Good	7000	m ²	\$6.50	\$45,500.00	\$35,544.53	
		Surface Course								
2033	20	Mill and Dispose of Surface Course	64-100	Poor-Good	7000	m²	\$12.00	\$84,000.00		
2000	20	50mm Surface Course	04 100	1001 0000	892.5	t	\$135.00	\$120,487.50		
								\$204,487.50	\$124,792.78	
2038	25	Localized Preventive - Rout and Seal	81-88	Satisfactory-Good	4500	m	\$1.50	\$6,750.00	\$3,640.89	
2043	30	Global Preventive - Slurry Seal	68-78	Satisfactory-Good	7000	m ²	\$6.50	\$45,500.00	\$21,691.79	
2048	35	Safety/Stopgap Maintenance - AC Patching/Leveling	N/A	N/A	5%	m²	\$30.00	\$10,500.00	\$4,424.40	
2053	40	Safety/Stopgap Maintenance - AC Patching/Leveling	N/A	N/A	10%	m²	\$30.00	\$21,000.00	\$7,821.04	
		Full Reconstruction	32-100							
		Remove Asphalt Full Depth		32-100		7000	m ²	\$15.00	\$105,000.00	
2058	45	Add and Compact Corrective Aggregate/Correct Crossfall (25mm avg.)			Serious-Good	420	t	\$35.00	\$14,700.00	
		40mm Base Course			686	t	\$125.00	\$85,750.00		
		50mm Surface Course			892.5	t	\$135.00	\$120,487.50		
								\$325,937.50	\$107,290.28	
2063	5	Localized Preventive - Rout and Seal	81-90	Satisfactory-Good	1000	m	\$1.50	\$1,500.00	\$436.41	
		Final PCI in 2063:	90	Good				Net:	\$306,967.90	
							Re	sidual Value:	\$85,346.08	
								Total Cost:	\$221,621.82	

The costs associated with the corresponding maintenance and rehabilitation decisions are outlined in the following three (3) charts:

The policy of <u>Municipality 1</u> is to strategically intervene with preventative maintenance measures over the course of the pavement's service life. Two (2) significant maintenance measures are performed on the pavement at various times and ultimately extend the service life of the pavement, prorating the total cost of the pavement over a longer period of time. Eventually, a full reconstruction is required and this cycle repeats. The total life cycle costs are substantially less when compared to Municipality 2 and 3, at a total of \$221,622 over 50 years.

			No Pr	eventive M&R					
Year	Age	Treatment	Δ PCI	PCI _q	Quantity	Unit	Unit Cost	Total Cost	Present Worth
2023	10	Safety/Stopgap Maintenance - AC Patching/Leveling	N/A	N/A	5%	m²	\$30.00	\$10,500.00	\$8,202.58
2028	15	Safety/Stopgap Maintenance - AC Patching/Leveling	N/A	N/A	10%	m²	\$30.00	\$21,000.00	\$14,499.78
2030	17	Safety/Stopgap Maintenance - AC Patching/Leveling	N/A	N/A	20%	m²	\$30.00	\$42,000.00	\$27,602.19
		Full Reconstruction			1				
		Remove Asphalt Full Depth			7000	m²	\$15.00	\$105,000.00	
2036	23	Add and Compact Corrective Aggregate/Correct Crossfall (25mm avg.)	10-100	Poor-Good	420	t	\$35.00	\$14,700.00	
		40mm Base Course			686	t	\$125.00	\$85,750.00	
		50mm Surface Course			892.5	t	\$135.00	\$120,487.50	
								\$325,937.50	\$184,707.88
2043	7	Safety/Stopgap Maintenance - AC Patching/Leveling	N/A	N/A	5%	m²	\$30.00	\$10,500.00	\$5,005.80
2048	12	Safety/Stopgap Maintenance - AC Patching/Leveling	N/A	N/A	10%	m²	\$30.00	\$21,000.00	\$8,848.79
2053	17	Safety/Stopgap Maintenance - AC Patching/Leveling	N/A	N/A	20%	m²	\$30.00	\$42,000.00	\$15,642.09
		Full Reconstruction							
		Remove Asphalt Full Depth			7000	m²	\$15.00	\$105,000.00	
2059	23	Add and Compact Corrective Aggregate/Correct Crossfall (25mm avg.)	10-100	Poor-Good	420	t	\$35.00	\$14,700.00	
		40mm Base Course			686	t	\$125.00	\$85,750.00	
		50mm Surface Course			892.5	t	\$135.00	\$120,487.50	
								\$325,937.50	\$104,673.45
		Final PCI in 2063:	86	Good				Net:	\$369,182.56
							Re	sidiual Value:	\$81,552.92
						_		Total Cost:	\$287,629.64

The policy of <u>Municipality 2</u> is to simply construct the pavement and wait until serious deficiencies begin to appear before acting. This approach unfortunately remains common still today. Over the last period of the pavement's life, maintenance is required to ensure safety and operation until the pavement becomes completely destroyed. Once the pavement has failed, a complete reconstruction is carried out restoring the pavement to new condition. This cycle repeats again until a second reconstruction is required. The total costs are substantial and total \$287,630 over 50 years.

The policy of <u>Municipality 3</u> is periodic resurfacing. The pavement is constructed and time passes until early signs of serious distress are observed. This occurs after the time when preventive maintenance is neither appropriate nor possible, but before the pavement becomes completely destroyed. Resurfacing is performed and restores the pavement to almost new condition. The pavement then deteriorates for the remainder of its life, requiring significant maintenance in the last years before it becomes completely destroyed. A full reconstruction is then carried out and the cycle continues. The total costs are in between that of Municipality 1 and 2 at \$260,038 over 50 years.

Resurfacing Only									
Year	Age	Treatment	Δ PCI	PCI _q	Quantity	Unit	Unit Cost	Total Cost	Present Worth
		Surface Course							
2028	15	Mill and Dispose of Surface Course	64-100	Poor-Good	7000	m²	\$12.00	\$84,000.00	
2020	15	50mm Surface Course	04-100	P001-0000	892.5	t	\$135.00	\$120,487.50	
								\$204,487.50	\$141,191.58
		Full Reconstruction							
		Remove Asphalt Full Depth		Serious-Good	7000	m ²	\$15.00	\$105,000.00	
2051	23	Add and Compact Corrective Aggregate/Correct Crossfall (25mm avg.)	10-100		420	t	\$35.00	\$14,700.00	
		40mm Base Course			686	t	\$125.00	\$85,750.00	
		50mm Surface Course			892.5	t	\$135.00	\$120,487.50	
								\$325,937.50	\$127,534.43
		Surface Course							
2067	15	Mill and Dispose of Surface Course	64-100	Poor-Good	7000	m²	\$12.00	\$84,000.00	
2007	15	50mm Surface Course	04-100	P001-0000	892.5	t	\$135.00	\$120,487.50	
								\$204,487.50	\$53,898.67
Final PCI in 2063: 66 Good Net:								\$322,624.67	
							Re	sidiual Value:	\$62,587.12
								Total Cost:	\$260,037.55

It may be easy to see upfront cost savings by understanding that as long as any costs associated with maintaining the pavement are deferred as long as possible, money will be saved. The reality is that extending a pavements service life prorates the total cost of the pavement over a longer period of time and ultimately becomes more economical in the long run. If preventive maintenance measures are strategically planned and carried out then the service life of the pavement can be maximized and substantial reconstruction costs can be deferred for longer periods of time. In a time when economy and efficiency are becoming more and more important, this type of proactive management is essential in the management of infrastructure.

4.1.1 Gravel Roads

The Township currently maintains approximately 344 km of gravel road. The proposed preservation management approach for this class of road is outlined in the following **Table 4** and **Table 5**.

Action	Frequency
Regrade surfaces to maintain smooth / safe driving surface and proper crossfall.	As needed, generally 2-3 times per year for higher volume gravel, or more frequently as necessary; 1-2 for lower volume.
Add calcium to tighten surface, retain aggregate and reduce dust.	Each spring on all roads of higher volume and as needed during summer months.
Ditching and brushing of right-of-ways to improve roadbed drainage and safety.	Complete road network every 10 years.

Table 4 – Preservation Management Approach- Gravel Surface

Table 5 – Capital Activities – Gravel Roads

Action	Frequency
Add layer (50 mm) of granular material to road surface.	Every 3 years for gravel roads.
Base and sub-base improvements.	As needed or as dictated by traffic volumes.
Reconstruct / convert to hard top.	As dictated by traffic volumes.

4.1.2 Surface Treated Roads

Surface treated roads have a hard wearing surface that must be preserved in order to be effective. The Township currently maintains 8 km of surface treated roads. Unlike gravel roads, a significant investment has been made in the surface and consequently these roads must be managed properly to obtain the longest possible service life from the surface.

Activity	Age (Years)	Ride Condition Rating	Estimated Service Life Extension (Years)
Slurry Seal	3	8	4
Single Surface Treatment	6	7	3
Double Surface Treatment	10	6	5
Pulverize and DST	14	<4	8



In addition to the noted preservation approach in **Table 6**, the following best management practices may be employed to preserve the surface, extend the service life and reduce life cycle costs of surface treated roads:

- 1. Surface treatment shall be applied to the entire road platform, from "grass to grass", including any shoulders. This will eliminate grading on surface treated roads, which has a tendency to damage the edge of the surface treatment and cause premature failure of the surface.
- 2. Suitable new technologies will be utilized where they can be demonstrated to reduce life cycle costs, such as fibre-reinforced surface treatment. This technology can be used to mitigate reflective cracking (if cracks are narrow and inactive) when a single or double surface treatment is applied over an aging surface. It can eliminate the need for pulverizing the underlying surface in certain situations and can reduce overall costs.
- Assess drainage and culvert needs prior to any significant renewal or rehabilitation strategy and complete any improvements concurrently. This will eliminate the need to cut / excavate a relatively new surface to replace a culvert.
- 4. Ditching and clearing (brushing) of the right-of-ways (ROW) to improve roadbed drainage and safety.

4.1.3 Asphalt Roads

Asphalt surfaces are the smoothest and most durable hard top surface used by the Township however; they are also the most expensive. The Township currently maintains 123 km of asphalt surface roads. Asphalt provides a constant, acceptable condition for the initial portion of its service life but then begins to deteriorate rapidly as it ages. Surface defects such as cracking and raveling are the first signs of the deterioration. If left untreated, the pavement will rapidly deteriorate to the point where reconstruction is the only option. A preservation management strategy can mitigate this by applying renewal treatments earlier in the pavements life before the conditions begin to deteriorate too far. **Table 7** below summarizes preservation management activities to be considered for asphalt roads:

Activity	Age (Years)	Ride Condition Rating	Estimated Service Life Extension (years)
Crack seal	2-6	9	2
Slurry Seal / Microsurface	4-8	8	4-6
Overlay	12-15	6-7	10
Pulverize and Pave	20-25	< 5	20
Reconstruct	30	< 4	30

 Table 7 – Preservation Management Approach – Rural Asphalt Roads

Note: Slurry seal can be used on lower volume paved roads (less than 1000 vehicles per day). For roads with volumes in excess of 1000 AADT, microsurfacing should be considered.



In addition to the above noted preservation approach, the following best management practices may be employed to extend the service life and reduce life cycle costs of asphalt roads:

- 1. Review the condition of other infrastructure, particularly underground infrastructure prior to implementing any major renewal or rehabilitation of the pavement. Any repairs or capital upgrades to other infrastructure should be coordinated. This should reduce utility cuts in newer asphalt.
- 2. Repair potholes in the surface in a timely fashion to prevent saturation and weakening of road base.
- 3. Undertake regular shouldering program of rural paved roads to promote proper drainage. Poorly maintained shoulders allow surface water to pond and saturate the road base, which weakens the base and leads to cracking at the edge of pavements.
- 4. Undertake a ditching program to ensure there is adequate drainage for road base on rural roads. This will reduce the likelihood of structural distresses caused by softening of the road base due to poor drainage.
- 5. Specify the appropriate type of performance graded asphalt cement for the location.
- 6. Undertake a clearing program to reduce shading of the roadbed and remove roots / vegetation from the road base.

4.2 Application of Preservation Management Approach

The preservation management activities detailed in each of the tables above are not necessarily intended or required to be completed on each and every road. Road deterioration rates and the type of deterioration will dictate when action should be taken and what kind of treatment is most appropriate. The intention of the above is to outline the series of techniques to be considered in an effort to realize and extend the useful service life of the road asset for the lowest overall lifecycle cost while maintaining the highest overall condition. As detailed in the life cycle costs analysis presented above, the preservation management approach to roads is proven to yield the lowest overall life-cycle costs.

Each of the preservation management activities for gravel, surface treatment and asphalt roads identified above (including route and seal, slurry seal, resurfacing etc.), shall be considered as part of the regular Road Needs Study Report every five (5) years. Recommendations on the specific treatments required shall be documented and prioritized in this Report.



4.3 HCB/LCB to Gravel Considerations

When deciding to change the surface of a road from HCB/LCB to gravel, there are many factors to consider. These factors are:

- Financial.
- Condition, Structure, and Drainage.
- Platform Width.
- Horizontal and Vertical alignment.
- Traffic Volumes.
- Less tangible benefits.
- Risk Management.

The MTO Inventory Manual provides guidance as to what the appropriate surface types should be for various AADT ranges (See **Table 1**). It is not recommended to 'lower' the surface type from HCB/LCB to gravel if the AADT volumes are greater than the design standard of 0-199.

5.0 Road Needs Study Summary Table

5.1 Types of Improvements

All roads were examined to appraise the extent and type of improvement necessary.

"Order of Magnitude" construction costs were developed for each of the below options on a per kilometre basis. An estimated cost for isolated frost heave repairs was also considered.

The below alternative rehabilitation strategies are considered preliminary in nature and are intended to assist in providing an order of magnitude cost estimate to rehabilitate the road. Further field investigations and engineering design is required to confirm and develop the rehabilitation strategies for each road.

5.1.1 Asphalt

High Class Bituminous roads (HCB) or hot mix asphalt roads have rehabilitation alternatives ranging from a simple overlay to complete reconstruction. The following is a listing of standard road rehabilitation techniques that were considered for HCB or hot mix asphalt roads.

- **RO1** Resurfacing, Single-Lift Overlay.
- **RO2** Resurfacing, Double-Lift Overlay.
- **RMP1** Resurfacing, Mill and Pave 1-Lift.

- PP1 Pulverize and Pave 1-Lift.
- PP2 Pulverize and Pave 2-Lifts.
- **Recon 1R** Excavate and Reconstruct Road and Pave 1-Lift Rural.
- **Recon 1S** Excavate and Reconstruct Road and Pave 1-Lift Semi-Urban.
- **Recon 2S** Excavate and Reconstruct Road and Pave 2-Lifts Semi-Urban.
- **Recon 2U** Excavate and Reconstruct Urban Road and Pave 2-Lifts Urban.
- **SS** Slurry Seal (Preventative Maintenance).
- **MS** Microsurfacing (Preventative Maintenance).
- **RS** Route and Seal (Preventative Maintenance).

5.1.2 Surface Treatment

Surface treated roads are generally able to be rehabilitated with either a single or double Low Class Bituminous (LCB) overlay treatment. They may also be upgraded to HCB pavement or downgraded to gravel. In some cases, previous resurfacing of LCB roads has occurred or the LCB surface or road structure has deteriorated to a state where a simple overlay surface treatment is not feasible. In these cases consideration can be given to removal or pulverizing of the existing surface treatment and placement of a new application. In some cases, where it is necessary to improve the overall roadbed structure, the addition of Granular A to build up the road and the reapplication of a surface treatment is recommended. The following is a listing of standard road rehabilitation techniques that were considered for LCB (surface treated) roads:

- **ST1** Single Surface Treatment.
- **ST2** Double Surface Treatment.
- **ST2R** Double Surface Treatment, with Removal of Existing.
- **ST2A** Double Surface Treatment, over New Granular A.
- **ST2PA** Double Surface Treatment, over Pulverized Existing and New Granular A.
- **ST2PAW** Double Surface Treatment, over Pulverized Existing and New Granular A with 1 m Widening.
- **SS** Slurry Seal (Preventative Maintenance).

5.1.3 Gravel

Gravel roads can likewise be upgraded with the reapplication of Gravel (G) or surface treatments (ST2).

5.2 Benchmark Construction Costs

The Unit Price Form found in **Appendix A** is based on average prices for the local area. The unit prices were used to prepare an array of benchmark construction costs.

The design standards in **Table 8** were utilized for development of the benchmark cost estimates for reconstruction. It should be noted that these are suggested standards and therefore should not necessarily be used as standards for detail design of roadway improvements.

Functional Classification	Surface Width (m)	Shoulder Width (m)	Granular A Depth (mm)	Granular B Depth (mm)	Hot Mix Depth (mm)*
Rural R200 (50 to 199 vpd)	6.0	1.5	150	450	-
Rural R300 (200 to 399 vpd)	6.0	1.5	150	450	16*
Rural R400 (400 to 999 vpd)	6.5	1.5	150	450	50
Semi - Urban Local Residential	6	1.5	150	450	50
Semi - Urban Local Industrial	6.5	1.5	150	450	50
Urban Local Residential	8.5	-	150	600	100
Urban Local Industrial	9.0	-	150	600	100

Table 8 – Design Standards for Construction Cost Estimates

Note - Prime and Double Surface Treatment is based on 16 mm of Hot Mix.

6.0 Improvement Plan

In the following tables you will find three (3) columns being used to describe the condition of the road; Surface Condition, Structural Adequacy, and Condition Rating. To better understand the prioritization of the lists, descriptions of these ratings can be found below.

Surface Condition: Surface conditions relate to driving ease, comfort and safety. Inadequacies for paved surface include excessive or uneven crowns, washboarding, raveling and bumpiness because of cracking, sealing, and rough patching. Inadequacies on loose top surfaces do not include situations that can be readily corrected by maintenance blading. They do include unconsolidated surfaces due to poorly graded or clean aggregate and permanent roughness due to insufficient depth of aggregate or weak subgrade. The effects of surface inadequacies in ascending order of seriousness are noise, vibration, sway, excessive steering effort and reduced speed. Rated on a scale of 1 to 10.

Structural Adequacy: The Structural Adequacy point rating relates to the capability of the surface and base courses to support a load and to resist deformation or rupture. Soft spots and frost boils are structural adequacy distress signs for loose top roads. For



paved surfaces, distress signs may be cracking, rutting, heaving, pot-holing, roughness, alligatoring, dishing, breakup, distortion, frost boils, etc. *Rated on a scale of 1 to 10*. **Condition Rating:** A holistic rating that sums point ratings from alignment, surface condition, surface width, level of service, structural adequacy, drainage and maintenance demands. The condition rating is one of the major factors used to calculate the Priority Rating. *Rated on a scale of 1 to 100*.

6.1 Road Needs

The Road Needs Summary Table is included on the next page, **Table 9.** This table notes the recommended Capital Construction Plan based on priorities throughout the Township. AADT is based on traffic counts completed by the Township. **All costs are based on 2019 dollars and should be adjusted for inflation based on program year, for budgeting purposes.** The capital improvements are listed in descending priority based on traffic volumes and Condition Rating, as described previously.

Table 9 – Township of Zorra Road Needs – Capital Construction Plan

Sect. No.	Road Name	From - To	Length (km)	AADT	Preliminary Improvement Type Recommendation	Cost (x1000)	Surface Condition	Structural Adequacy	Condition Rating
NOW Ne	eds					_			
112	Embro St. Beachville	From Queen St. To 43 rd Line	0.5	250	Recon 1S - Full Reconstruction + 1 Lift	\$197	3	4	42
46	Road 92	From 25 th Line To 27 th Line	1.4	800	Recon 1R - Full Reconstruction + 1 Lift	\$551	5	6	63
69	Delatre St. E	From Mills Street To 21 st Line	0.3	250	Recon 1S - Full Reconstruction + 1 Lift	\$118	5	7	52
53	Road 96	From 13 th Line To 15 th Line	1.4	825	Recon 1R - Full Reconstruction + 1 Lift	\$551	6	7	64
116	Hampden St.	From Cemetery Gates To North Town Line	0.2	75	ST2A - Double Surface Treatment with Granular A	\$14	4	5	43
64	Sullivan	From Washington St. E. To Road 68	0.2	75	Recon 1S - Full Reconstruction + 1 Lift	\$79	4	5	44
98	25 th Line	From Road 92 To CPR Crossing	0.2	250	Recon 1S - Full Reconstruction + 1 Lift	\$79	6	7	55
8	15 th Line	From Road 68 To Road 74	2.5	600	Recon 1R - Full Reconstruction + 1 Lift	\$983	5	6	64
113	Piovesan St.	From Embro St. To Embro St.	1	75	Recon 1S - Full Reconstruction + 1 Lift	\$393	4	5	45
117	Davey St.	From Dead End North to North Town Line	0.2	125	ST2A - Double Surface Treatment with Granular A	\$14	6	7	49
110	Mcnab St.	From Road 60 To Road 60 (U SHAPE)	0.7	125	Recon 1S - Full Reconstruction + 1 Lift	\$275	6	7	50
97	Colborne St. Lakeside	From CPR Crossing To Queen St.	0.2	100	Recon G - Full Reconstruction 6m Gravel Road	\$22	6	6	48
99	Queen St. Lakeside	From King St. To Dead End At South	0.3	75	Recon 1S - Full Reconstruction + 1 Lift	\$118	5	6	47
723	Road 78	From 35 th Line the 37 th Line	1.4	650	Recon 1R - Full Reconstruction + 1 Lift	\$551	6	6	67
107	Newton St.	From 31 st Line To North Town Line	0.3	75	Recon 1S - Full Reconstruction + 1 Lift	\$118	5	6	51
837	Bates Lane	From 19 th Hwy. To End Of Road	0.3	50	Recon 1S - Full Reconstruction + 1 Lift	\$118	5	6	48

Sect. No.	Road Name	From - To	Length (km)	AADT	Preliminary Improvement Type Recommendation	Cost (x1000)	Surface Condition	Structural Adequacy	Condition Rating
839	Young Crescent	From 19 th Hwy. To End Of Road	0.3	50	Recon 1S - Full Reconstruction + 1 Lift	\$118	6	7	50
297	Road 80	From End Of Commissioner (East) to 0.4km East	0.4	200	Recon 1R - Full Reconstruction + 1 Lift	\$157	5	5	62
58	Perth-Oxford Road	From 35 th Line To 37 th Line	0.7	350	Recon 1R - Full Reconstruction + 1 Lift	\$275	6	7	68
161	25 th Line	From Thames River To Road 60	0.7	100	Recon 1R - Full Reconstruction + 1 Lift	\$275	6	7	69
1-5 Yea	r Needs								
100	Sunova Cres.	From Road 92 To 25 th Line	1.6	500	PP1 - Pulverize and Pave 1 Lift	\$253	6	9	53
11	31 st Line	From Road 78 To Road 84	3.1	1250	Recon 1R - Full Reconstruction + 1 Lift	\$1,219	6	8	69
17	35 th Line	From Road 68 To Road 74	3.1	900	Recon 1R - Full Reconstruction + 1 Lift	\$1,219	6	10	71
722	Road 78	From 31st Line to 33rd Line	1.4	700	Recon 1R - Full Reconstruction + 1 Lift	\$551	6	8	70
12	31 st Line	From Road 84 To Road 88	3.1	550	Recon 1R - Full Reconstruction + 1 Lift	\$1,219	6	9	70
62	Milton St.	From Washington St. E. To Road 68	0.2	75	PP1 - Pulverize and Pave 1 Lift	\$32	6	10	55
724	Road 92	From 19 th Line To 23rd Line	1.42	950	PP1 - Pulverize and Pave 1 Lift	\$225	7	11	74
45	Road 84	From 45 th Line To 47 th Line	1.4	900	PP1 - Pulverize and Pave 1 Lift	\$221	7	11	74
54	Road 96	From 15 th Line To 19 th Line	1.4	825	PP1 - Pulverize and Pave 1 Lift	\$221	7	11	74
52	Road 96	From Cobble Hills Road To 13th Line	1.4	800	PP1 - Pulverize and Pave 1 Lift	\$221	7	11	74
41	Road 78	From 33 rd Line To 35 th Line	1.4	700	PP1 - Pulverize and Pave 1 Lift	\$221	7	11	74
57	Perth-Oxford Road	From 33 rd Line To 35th Line	0.7	350	Recon 1R - Full Reconstruction + 1 Lift	\$275	6	10	72
55	Perth-Oxford Road	From 29 th Line To 31 st Line	0.7	350	PP1 - Pulverize and Pave 1 Lift	\$111	7	11	74
56	Perth-Oxford Road	From 31st Line To 33rd Line	0.7	350	PP1 - Pulverize and Pave 1 Lift	\$111	7	11	74
19	35 th Line	From Road 78 To Road 84	3.1	50	PP1 - Pulverize and Pave 1 Lift	\$490	7	11	74

Sect. No.	Road Name	From - To	Length (km)	AADT	Preliminary Improvement Type Recommendation	Cost (x1000)	Surface Condition	Structural Adequacy	Condition Rating
6-10 Yeo	ar Needs								
27	Road 64	From Hunt Road To 15 th Line	1.1	1300	PP1 - Pulverize and Pave 1 Lift	\$174	7	12	73
32	Road 74	From 15 th Line To 19 th Line	1.4	1200	PP1 - Pulverize and Pave 1 Lift	\$221	7	12	74
725	Road 92	FROM 23 rd Line TO 25 th Line	1.42	1000	PP1 - Pulverize and Pave 1 Lift	\$225	7	12	75
48	Road 92	From 29 th Line To 31 st Line	1.4	1000	PP1 - Pulverize and Pave 1 Lift	\$221	7	12	76
25	Road 60	From 25 th Line To 27 th Line	1.9	300	PP1 - Pulverize and Pave 1 Lift	\$300	6	12	73
23	Road 60	From 17 th Line To 21 st Line	0.6	200	PP1 - Pulverize and Pave 1 Lift	\$95	7	12	75

Notes:

1. Rehabilitation strategy to be confirmed by geotechnical investigations at detail design.

2. Timing of storm sewer/culvert work should be considered in conjunction with road reconstruction and vice versa, where applicable.

3. Costing is zero for roads within the network but maintained by others (i.e. boundary roads).



6.2 Annual Resurfacing Program

Based on typical degradation rates for gravel roads, surface treatment, and hot mix, a resurfacing program / budget is recommended, in addition to the noted capital construction works, as follows:

Hot Mix Paved Roads:

- 122.7 km of paved roads (HCB).
- Degradation rate 0.25 / year (rating drops from 10 to 5, over a 20-year period).
- Annual resurfacing 6.1 km / year.
- Annual budget \$1,732,400: (6.1 km / year x \$142,000 / In RMP1 x 2 lanes).

Surface Treated Roads:

- 7.8 km of surface treated roads (LCB).
- Degradation rate 0.625 / year (rating drops from 10 to 5, over a 7-year period).
- Annual resurfacing 1.1 km / year.
- Annual budget \$26,950 (1.1 km / year x \$25,000 / km \$T1).

Gravel roads require regular maintenance. Maintenance includes regular grading and reapplication of new gravel. Typically, gravel roads should be resurfaced on a 3 year cycle.

Gravel Roads:

- 343.7 km of earth / gravel roads.
- 50 mm gravel every 3 years.
- Annual gravelling of 114.6 km.
- Granular A (\$12,000 / km).
- Annual budget \$1,375,200 (114.6 km / year x \$12,000 G) **.

** Cost based on supply and application of gravel by external forces.

The total resurfacing program, (hot mix, surface treatment and gravel) is estimated at \$3,134,550 per year.

Relative road preservation / resurfacing priorities for all roads not included in the previous Capital Reconstruction priorities table are listed below in **Table 10**, Township of Zorra's Resurfacing Priorities. Roads are listed in order of descending preservation priorities.



Table 10 – Township	of Zorra, Resurfacing	Priorities
---------------------	-----------------------	-------------------

Sect. No.	Road Name	From - To	Length (km)	AADT	Preliminary Improvement Type Recommendation	Cost (x1000)	Surface Condition	Structural Adequacy	Condition Rating
266	Road 66	From Hunt Road To 15 th Line	1.25	800	G - Gravel (50mm)	\$14	7	14	61
33	Road 74	From 19 th Line To 23 rd Line	1.4	1350	RMP1 - Mill & Pave, 1 Lift	\$398	7	13	69
726	Sunova Cres	From Road 92 To 25 th Line	0.3	500	G - Gravel (50mm)	\$3	7	14	61
139	15 th Line	From Road 62 To Road 64	1.4	800	G - Gravel (50mm)	\$16	7	14	67
300	Road 82	From 37 th Line To 41 st Line	1.9	150	G - Gravel (50mm)	\$22	7	14	53
834	Hunt Road	From Road 60 TO CN RAIL	0.7	150	G - Gravel (50mm)	\$8	6	10	53
138	15 th Line	From Road 60 To Road 62	1.5	800	G - Gravel (50mm)	\$17	8	16	70
818	North Town Line	19 th Line To Ingersoll Boundary	0.4	800	Preventative Maintenance	-	9	17	70
63	St Patrick St	From Brock St to Road 68	0.2	600	Preventative Maintenance	-	8	16	68
101	Cornelia St.	From Road 96 To Dead End	0.2	75	G - Gravel (50mm)	\$2	6	10	53
744	Elizabeth St. Harrington	From Count Rd. 28 To 152m South Dead End	0.2	75	G - Gravel (50mm)	\$2	6	10	53
171	25 th Line	From Road 96 To Wildwood Road	1.4	100	G - Gravel (50mm)	\$16	6	12	56
10	31 st Line	From Road 74 To Road 78	3.1	2200	RO1 - Hot Mix Overlay, 1 Lift	\$436	8	15	79
115	Cobble Hills Road	From Road 78 To Road 84	1.6	1800	ST1 - Single Surface Treatment	\$39	7	14	78
28	Road 64	From 15 th Line To 17 th Line	2	1300	RMP1 - Mill & Pave, 1 Lift	\$569	8	14	77



Sect. No.	Road Name	From - To	Length (km)	AADT	Preliminary Improvement Type Recommendation	Cost (x1000)	Surface Condition	Structural Adequacy	Condition Rating
746	Albert St. Harrington	From Road 96 To Victoria St.	0.2	200	G - Gravel (50mm)	\$2	8	16	65
182	27 th Line	From Road 96 To Perth County Road 21	1.9	75	G - Gravel (50mm)	\$22	7	14	58
1	Cobble Hills Road	From Road 68 To Road 74	1.6	1800	Preventative Maintenance	-	9	17	79
111	Haines St.	From Ingersoll W. Boundary To West to Dead End +- 8.3M	0.2	75	RMP1 - Mill & Pave, 1 Lift	\$57	7	14	59
108	Pemberton St.	From North Town Line To CNR Tracks	0.5	600	Preventative Maintenance	-	10	20	74
833	Road 62	From 33 rd To 35 th Line	0.9	150	G - Gravel (50mm)	\$10	7	14	65
745	Victoria St. Harrington	From Road 96 To East ST	1.1	200	G - Gravel (50mm)	\$13	8	16	67
119	Ralph St	From 37 th Line To End Of Road	0.4	50	G - Gravel (50mm)	\$5	7	13	58
106	North Town Line	From 33 rd Line To 31 st Line	0.6	800	Preventative Maintenance	-	10	20	76
819	North Town Line	Ingersoll Boundary To 31 st Line	1.2	800	Preventative Maintenance	-	10	20	76
330	Perth-Oxford Road	From 25 th Line To 27 th Line	1.4	350	G - Gravel (50mm)	\$16	6	13	71
2	Cobble Hills Road	From Road 84 To Skee-Hi Resort Entrance	1.55	1025	RMP1 - Mill & Pave, 1 Lift	\$441	7	14	78
336	Perth-Oxford Road	From 37 th Line To 41 st Line	0.7	300	G - Gravel (50mm)	\$8	6	13	71
337	Perth-Oxford Road	From 41 st Line To 43 rd Line	0.7	350	G - Gravel (50mm)	\$8	6	13	72
118	Charles St	From 37 th Line To End Of Road	0.1	50	G - Gravel (50mm)	\$1	7	14	60
5	Cobble Hills Road	From Road 96 To Elginfield	1.7	1675	R01 - Hot Mix Overlay, 1 Lift	\$239	8	15	81



Sect. No.	Road Name	From - To	Length (km)	AADT	Preliminary Improvement Type Recommendation	Cost (x1000)	Surface Condition	Structural Adequacy	Condition Rating
176	27 th Line	From Road 68 To Road 74	0.5	100	G - Gravel (50mm)	\$6	7	14	65
181	27 th Line	From Road 92 To Road 96	3.1	125	G - Gravel (50mm)	\$36	8	15	66
272	Road 66	From 33 rd Line To 37 th Line	2.5	175	G - Gravel (50mm)	\$29	7	14	69
36	Road 74	From 27 th Line To 29 th Line	0.8	1400	RO1 - Hot Mix Overlay, 1 Lift	\$113	8	15	81
37	Road 74	From 29 th Line To 31 st Line	1.3	1400	RO1 - Hot Mix Overlay, 1 Lift	\$183	8	15	81
109	Cemetery Lane	From Pemberton St. to Cemetery Gates	0.3	50	RO1 - Hot Mix Overlay, 1 Lift	\$42	8	15	62
114	Cobble Hills Road	From Road 74 To Road 78	1.6	1725	ST1 - Single Surface Treatment	\$39	8	16	82
180	27 th Line	From Road 88 To Road 92	3.1	75	G - Gravel (50mm)	\$36	8	15	64
43	Road 84	From 41 st Line To 43 rd Line	1.4	900	RMP1 - Mill & Pave, 1 Lift	\$398	8	13	79
44	Road 84	From 43 rd Line To 45 th Line	1.4	900	RMP1 - Mill & Pave, 1 Lift	\$398	8	13	79
4	Cobble Hills Road	From Road 92 To Road 96	1.6	1350	RO1 - Hot Mix Overlay, 1 Lift	\$225	8	15	81
225	43 rd Line	From Road 68 To Road 74	3.1	75	G - Gravel (50mm)	\$36	7	13	65
322	Road 92	From 37 th Line To 41 st Line	1.4	400	G - Gravel (50mm)	\$16	8	15	75
323	Road 92	From 41 st Line To 43 rd Line	1.4	400	G - Gravel (50mm)	\$16	8	15	75
16	33 rd Line	From Road 66 To Road 68	1.3	650	RMP1 - Mill & Pave, 1 Lift	\$370	7	14	78
31	Road 74	From 13 th Line To 15 th Line	1.4	1200	RO1 - Hot Mix Overlay, 1 Lift	\$197	8	15	81
331	Perth-Oxford Road	From 27 th Line To 29 th Line	0.25	350	G - Gravel (50mm)	\$3	7	14	75



Sect. No.	Road Name	From - To	Length (km)	AADT	Preliminary Improvement Type Recommendation	Cost (x1000)	Surface Condition	Structural Adequacy	Condition Rating
30	Road 74	From Cobble Hills Road To 13 th Line	1.4	1100	RO1 - Hot Mix Overlay, 1 Lift	\$197	8	15	81
160	23 rd Line	From Road 96 To WILDWOOD Road	3.4	150	G - Gravel (50mm)	\$39	7	13	71
325	Road 92	From 45 th Line To Zorra/East Zorra- Tavistock Line	1.4	150	G - Gravel (50mm)	\$16	6	13	71
338	Perth-Oxford Road	From 43 rd Line To 45 th Line	0.7	350	G - Gravel (50mm)	\$8	7	14	76
339	Perth-Oxford Road	From 45 th Line To Zorra/East Zorra- Tavistock Line	0.7	350	G - Gravel (50mm)	\$8	7	14	76
170	25 th Line	From Road 92 To Road 96	3.1	200	G - Gravel (50mm)	\$36	7	14	73
39	Road 74	From 33 rd Line To 35 th Line	1.4	1450	Preventative Maintenance	-	9	16	83
42	Road 84	From 37 th Line To 41 st Line	1.4	900	RO1 - Hot Mix Overlay, 1 Lift	\$197	8	15	81
271	Road 66	From 31 st Line To 33 rd Line	1.2	175	G - Gravel (50mm)	\$14	8	16	73
287	Road 78	From 13 th Line To 15 th Line	1.4	325	G - Gravel (50mm)	\$16	7	14	76
288	Road 78	From 15 th Line To 19 th Line	1.4	325	G - Gravel (50mm)	\$16	7	14	76
38	Road 74	From 31 st Line To 33 rd Line	1.4	1400	Preventative Maintenance	-	9	16	83
273	Road 66	From 37 th Line To Lot 19/20	1.2	100	G - Gravel (50mm)	\$14	7	15	70
13	31 st Line	From Road 88 To Road 92	3.1	700	RMP1 - Mill & Pave, 1 Lift	\$881	8	14	80
244	Zorra/East Zorra- Tavistock Line	From Road 88 To Road 92	1.6	150	G - Gravel (50mm)	\$18	6	13	72



Sect. No.	Road Name	From - To	Length (km)	AADT	Preliminary Improvement Type Recommendation	Cost (x1000)	Surface Condition	Structural Adequacy	Condition Rating
232	45 th Line	From Road 66 To Road 68	2.7	125	G - Gravel (50mm)	\$31	8	14	71
195	31 st Line	From Road 92 To Road 96	3.1	200	G - Gravel (50mm)	\$36	6	13	74
324	Road 92	From 43 rd Line To 45 th Line	1.4	200	G - Gravel (50mm)	\$16	7	15	74
14	33rd Line	From Road 62 To Road 64	1.5	800	RO1 - Hot Mix Overlay, 1 Lift	\$211	8	15	81
207	35 th Line	From Road 62 To Road 64	1.4	50	G - Gravel (50mm)	\$16	8	16	67
157	23 rd Line	From Road 84 To Road 88	3.1	225	G - Gravel (50mm)	\$36	8	15	75
24	Road 60	From 21 st Line To 25 th Line	1.8	300	RMP1 - Mill & Pave, 1 Lift	\$512	7	14	77
15	33 rd Line	From Road 64 To Road 66	1.4	675	RO1 - Hot Mix Overlay, 1 Lift	\$197	8	15	81
269	Road 66	From 25 th Line To 27 th Line	1.9	100	G - Gravel (50mm)	\$22	8	16	72
166	25 th Line	From Road 68 To Road 74	3.1	425	G - Gravel (50mm)	\$36	8	15	79
218	41 st Line	From Road 68 To Road 74	3.1	275	G - Gravel (50mm)	\$36	8	16	77
308	Road 88	From 19 th Line To 23 rd Line	1.4	150	G - Gravel (50mm)	\$16	7	14	74
268	Road 66	From 21 st Line To 25 th Line	1.8	100	G - Gravel (50mm)	\$21	8	15	72
293	Road 78	From 29 th Line To 31 st Line	1.4	725	G - Gravel (50mm)	\$16	8	16	82
40	Road 74	From 35 th Line To 37 th Line	1.4	1475	Preventative Maintenance	-	9	17	85
267	Road 66	From 15 th Line To 21 st Line	1.4	100	G - Gravel (50mm)	\$16	8	16	73
310	Road 88	From 25 th Line To 27 th Line	1.4	100	G - Gravel (50mm)	\$16	6	12	73



Sect. No.	Road Name	From - To	Length (km)	AADT	Preliminary Improvement Type Recommendation	Cost (x1000)	Surface Condition	Structural Adequacy	Condition Rating
286	Road 78	From Cobble Hills Road To 13 th Line	1.4	100	G - Gravel (50mm)	\$16	7	14	73
188	29 th Line	From Road 92 To Road 96	3.1	325	G - Gravel (50mm)	\$36	8	15	79
253	Road 62	From Hunt Road To 15 th Line	1.25	200	G - Gravel (50mm)	\$14	7	14	77
299	Road 80	From 41 st Line To 43 rd Line	1.4	200	G - Gravel (50mm)	\$16	8	15	77
3	Cobble Hills Road	From Road 88 To Road 92	1.55	1250	Preventative Maintenance	-	9	17	85
270	Road 66	From 27 th Line To 31 st Line	2.4	75	G - Gravel (50mm)	\$28	8	15	73
311	Road 88	From 27 th Line To 29 th Line	0.8	100	G - Gravel (50mm)	\$9	8	16	74
274	Road 66	From 41 st Line To 43 rd Line	0.7	100	G - Gravel (50mm)	\$8	8	16	74
22	Road 60	From 15 th Line To 17 th Line	1.8	200	RMP1 - Mill & Pave, 1 Lift	\$512	7	14	78
152	21 st Line	From Road 66 To Road 68	1.3	75	G - Gravel (50mm)	\$15	8	17	74
155	23 rd Line	From Road 74 To Road 78	3.1	100	G - Gravel (50mm)	\$36	7	15	75
168	25 th Line	From Road 84 To Road 88	3.1	100	G - Gravel (50mm)	\$36	7	13	75
309	Road 88	From 23 rd Line To 25 th Line	1.4	100	G - Gravel (50mm)	\$16	8	15	75
21	Road 60	From Hunt Road To 15 th Line	1.1	300	RMP1 - Mill & Pave, 1 Lift	\$313	8	14	80
130	Hunt Road	From Road 66 To Road 68	0.6	150	G - Gravel (50mm)	\$7	8	15	77
165	25 th Line	From Road 66 To Road 68	1.3	150	G - Gravel (50mm)	\$15	7	14	77
167	25 th Line	From Road 74 To Road 78	3.1	150	G - Gravel (50mm)	\$36	8	15	77



Sect. No.	Road Name	From - To	Length (km)	AADT	Preliminary Improvement Type Recommendation	Cost (x1000)	Surface Condition	Structural Adequacy	Condition Rating
215	39 th Line	From 37 th Line To 41 st Line	2.7	75	G - Gravel (50mm)	\$31	7	14	74
217	41 st Line	From Road 66 To Road 68	1.4	75	G - Gravel (50mm)	\$16	8	16	74
189	29 th Line	From Road 96 To Perth County Road 21	3.3	225	G - Gravel (50mm)	\$38	8	15	79
7	15 th Line	From Road 66 To Road 68	1.3	1300	Preventative Maintenance	-	9	18	86
298	Road 80	From 0.4km East of Commissioner (East) To 41st Line	0.4	200	G - Gravel (50mm)	\$5	8	16	79
172	27 th Line	From Road 60 To Road 62	1.4	100	G - Gravel (50mm)	\$16	7	13	76
220	41 st Line	From Road 78 To Road 84	3.1	100	G - Gravel (50mm)	\$36	7	14	76
314	Road 88	From 33 rd Line To 35 th Line	1.4	100	G - Gravel (50mm)	\$16	8	15	76
758	Road 88	From 31 st Line To 33 rd Line	1.4	100	G - Gravel (50mm)	\$16	8	16	76
158	23 rd Line	From Road 88 To Road 92	3.1	250	G - Gravel (50mm)	\$36	8	17	80
823	Road 78	From 25 th Line To 27 th Line	1.4	400	G - Gravel (50mm)	\$16	8	16	82
824	Road 78	From 27 th Line To 29 th Line	0.8	400	G - Gravel (50mm)	\$9	8	16	82
239	45 th Line	From Road 96 To Perth County Road 21	3.4	125	G - Gravel (50mm)	\$39	7	14	77
233	45 th Line	From Road 68 To Road 74	3.1	125	G - Gravel (50mm)	\$36	8	16	77
219	41 st Line	From Road 74 To Road 78	3.1	150	G - Gravel (50mm)	\$36	8	15	78
243	Zorra/East Zorra- Tavistock Line	From Road 84 To Road 88	1.6	150	G - Gravel (50mm)	\$18	8	16	78



Sect. No.	Road Name	From - To	Length (km)	AADT	Preliminary Improvement Type Recommendation	Cost (x1000)	Surface Condition	Structural Adequacy	Condition Rating
245	Zorra/East Zorra- Tavistock Line	From Road 92 To Road 96	1.6	150	G - Gravel (50mm)	\$18	7	14	78
835	Zorra/East Zorra- Tavistock Line	From Road 96 To Perth-Oxford Road	1.6	150	G - Gravel (50mm)	\$18	7	14	78
153	21 st Line	From Road 68 To Road 74	1.2	75	G - Gravel (50mm)	\$14	8	16	75
206	33 rd Line	From Road 96 To Perth County Road 21	3.4	50	G - Gravel (50mm)	\$39	7	13	74
6	15 th Line	From Road 64 To Road 66	1.5	750	Preventative Maintenance	-	9	17	85
826	Road 60	From 27 th Line To Ingersoll Boundary	1.3	1875	Preventative Maintenance	-	10	20	88
154	23 rd Line	From Road 68 To Road 74	3.1	100	G - Gravel (50mm)	\$36	7	15	77
164	25 th Line	From Road 64 To Road 66	1.4	100	G - Gravel (50mm)	\$16	7	14	77
235	45 th Line	From Road 78 To Road 84	3.1	125	G - Gravel (50mm)	\$36	8	15	78
796	Road 78	From 19 th Line To 23 rd Line	1.4	325	G - Gravel (50mm)	\$16	8	16	82
805	Road 78	From 23 rd Line To 25 th Line	1.4	325	G - Gravel (50mm)	\$16	8	16	82
131	13 th Line	From Road 68 To Road 74	3	75	G - Gravel (50mm)	\$35	7	14	76
137	13 th Line	From Road 96 To Road 98	3.4	75	G - Gravel (50mm)	\$39	7	14	76
179	27 th Line	From Road 84 To Road 88	3.1	75	G - Gravel (50mm)	\$36	7	15	76
263	Road 64	From 27 th Line To 31 st Line	2.4	75	G - Gravel (50mm)	\$28	8	15	76
128	Hunt Road	From Road 62 To Road 64	0.7	150	G - Gravel (50mm)	\$8	8	15	79



Sect. No.	Road Name	From - To	Length (km)	AADT	Preliminary Improvement Type Recommendation	Cost (x1000)	Surface Condition	Structural Adequacy	Condition Rating
129	Hunt Road	From Road 64 To Road 66	0.7	150	G - Gravel (50mm)	\$8	8	15	79
144	15 th Line	From Road 78 To Road 84	3.1	150	G - Gravel (50mm)	\$36	8	15	79
143	15 th Line	From Road 74 To Road 78	3.1	225	G - Gravel (50mm)	\$36	8	16	81
196	31ST Line	From Road 96 To Perth County Road 21	3.2	75	G - Gravel (50mm)	\$37	7	14	77
228	43 rd Line	From Road 84 To Road 88	3.1	75	G - Gravel (50mm)	\$36	8	15	77
224	41 st Line	From Road 96 To Road 98	3.2	125	G - Gravel (50mm)	\$37	8	15	79
20	Road 58	From 17 th Line To End Of Road	1.1	150	RO1 - Hot Mix Overlay, 1 Lift	\$155	8	15	80
127	Hunt Road	From Road 60 To Road 62	0.7	150	G - Gravel (50mm)	\$8	8	15	80
231	43 rd Line	From Road 96 To Perth County Road 21	3.2	150	G - Gravel (50mm)	\$37	7	16	80
242	Zorra/East Zorra- Tavistock Line	From Road 78 To Road 84	1.6	150	G - Gravel (50mm)	\$18	8	16	80
18	35 th Line	From Road 74 To Road 78	3.1	175	RO1 - Hot Mix Overlay, 1 Lift	\$436	8	15	81
315	Road 88	From 35 th Line To 37 th Line	1.4	225	G - Gravel (50mm)	\$16	8	16	82
757	Road 92	35 th Line To 37 th Line	1.4	925	Preventative Maintenance	-	9	18	87
148	15 th Line	From Road 96 To Elginfield	3.4	100	G - Gravel (50mm)	\$39	7	15	79
201	33 rd Line	From Road 74 To Road 78	3.1	100	G - Gravel (50mm)	\$36	8	15	79
234	45 th Line	From Road 74 To Road 78	3.1	125	G - Gravel (50mm)	\$36	8	16	80



Sect. No.	Road Name	From - To	Length (km)	AADT	Preliminary Improvement Type Recommendation	Cost (x1000)	Surface Condition	Structural Adequacy	Condition Rating
200	33 rd Line	From Road 68 To Road 74	3.1	200	G - Gravel (50mm)	\$36	8	16	82
205	33 rd Line	From Road 92 To Road 96	3.1	50	G - Gravel (50mm)	\$36	7	15	77
329	Wildwood Road	From 19 th Line To 23 rd Line	1.4	50	G - Gravel (50mm)	\$16	7	14	77
169	25 th Line	From Road 88 To Road 92	1.5	150	G - Gravel (50mm)	\$17	8	16	81
236	45 th Line	From Road 84 To Road 88	3.1	150	G - Gravel (50mm)	\$36	8	16	81
241	Zorra/East Zorra- Tavistock Line	From Road 74 To Road 78	1.6	150	G - Gravel (50mm)	\$18	8	17	81
177	27 th Line	From Road 74 To Road 78	3.1	25	G - Gravel (50mm)	\$36	7	14	75
216	41 st Line	From Domtar Line To Road 66	1.1	75	G - Gravel (50mm)	\$13	8	16	79
756	Road 92	33 rd Line TO 35 th Line	1.4	800	Preventative Maintenance	-	9	18	87
755	Road 92	31 st Line TO 33 rd Line	1.4	775	Preventative Maintenance	-	9	18	87
162	25 th Line	From Road 60 To Road 62	1.4	100	G - Gravel (50mm)	\$16	8	15	80
262	Road 64	From 25 th Line To 27 th Line	1.9	100	G - Gravel (50mm)	\$22	8	16	80
185	29 th Line	From Road 78 To Road 84	3.1	75	G - Gravel (50mm)	\$36	8	15	79
186	29 th Line	From Road 84 To Road 88	3.1	75	G - Gravel (50mm)	\$36	8	16	79
223	41 st Line	From Road 92 To Road 96	3.1	75	G - Gravel (50mm)	\$36	8	15	79
227	43 rd Line	From Road 78 To Road 84	3.1	75	G - Gravel (50mm)	\$36	8	16	79



Sect. No.	Road Name	From - To	Length (km)	AADT	Preliminary Improvement Type Recommendation	Cost (x1000)	Surface Condition	Structural Adequacy	Condition Rating
221	41 st Line	From Road 84 To Road 88	3.1	125	G - Gravel (50mm)	\$36	8	16	81
791	Road 74	From 23 rd Line To 25 th Line	1.3	1400	Preventative Maintenance	-	10	19	89
792	Road 74	From 25 th Line To 27 th Line	1.4	1400	Preventative Maintenance	-	10	19	89
265	Road 64	From 33 rd Line To 35 th Line	0.9	50	G - Gravel (50mm)	\$10	7	14	78
156	23 rd Line	From Road 78 To Road 84	3.1	150	G - Gravel (50mm)	\$36	8	16	82
255	Road 62	From 21 st Line To 25 th Line	1.8	150	G - Gravel (50mm)	\$21	8	16	82
256	Road 62	From 25 th Line To 27 th Line	1.9	150	G - Gravel (50mm)	\$22	8	16	82
260	Road 64	From 19 th Line To 27 th Line	0.1	150	G - Gravel (50mm)	\$1	8	16	82
307	Road 88	From 15 th Line To 19 th Line	1.4	150	G - Gravel (50mm)	\$16	8	16	82
822	Road 64	From 17 th Line To 21 st Line	0.6	1300	Preventative Maintenance	-	10	19	89
226	43 rd Line	From Road 74 To Road 78	3.1	75	G - Gravel (50mm)	\$36	8	16	80
135	13 th Line	From Road 88 To Road 92	3.1	100	G - Gravel (50mm)	\$36	8	16	81
136	13 th Line	From Road 92 To Road 96	3.1	100	G - Gravel (50mm)	\$36	8	16	81
163	25 th Line	From Road 62 To Road 64	1.4	100	G - Gravel (50mm)	\$16	8	16	81
173	27 th Line	From Road 62 To Road 64	3	100	G - Gravel (50mm)	\$35	8	16	81
174	27 th Line	From Road 64 To Road 66	1.4	100	G - Gravel (50mm)	\$16	8	16	81
175	27 th Line	From Road 66 To Road 68	1.3	100	G - Gravel (50mm)	\$15	8	16	81



Sect. No.	Road Name	From - To	Length (km)	AADT	Preliminary Improvement Type Recommendation	Cost (x1000)	Surface Condition	Structural Adequacy	Condition Rating
183	29 th Line	From Road 68 To Road 74	3.1	100	G - Gravel (50mm)	\$36	8	15	81
222	41 st Line	From Road 88 To Road 92	3.1	100	G - Gravel (50mm)	\$36	8	16	81
238	45 th Line	From Road 92 To Road 96	3.1	100	G - Gravel (50mm)	\$36	8	16	81
804	33 rd Line	From Road 78 To Road 84	3.1	100	G - Gravel (50mm)	\$36	8	16	81
9	31 st Line	From Road 68 To Road 74	3.1	1200	Preventative Maintenance	-	10	19	89
740	Road 64	From 21 st Line To 19 th Line	1.7	1200	Preventative Maintenance	-	10	19	89
214	35 th Line	From Road 96 To Perth County Road 21	3.3	50	G - Gravel (50mm)	\$38	8	15	79
257	Road 62	From 27 th Line To 19 th Line	0.8	125	G - Gravel (50mm)	\$9	8	16	82
132	13 th Line	From Road 74 To Road 78	3.1	75	G - Gravel (50mm)	\$36	8	16	81
133	13 th Line	From Road 78 To Road 84	3.1	75	G - Gravel (50mm)	\$36	8	16	81
134	13 th Line	From Road 84 To Road 88	3.1	75	G - Gravel (50mm)	\$36	8	16	81
145	15 th Line	From Road 84 To Road 88	3.1	75	G - Gravel (50mm)	\$36	8	16	81
203	33 rd Line	From Road 84 To Road 88	3.1	75	G - Gravel (50mm)	\$36	8	16	81
212	35 th Line	From Road 88 To Road 92	3.1	75	G - Gravel (50mm)	\$36	8	16	81
237	45 th Line	From Road 88 To Road 92	3.1	75	G - Gravel (50mm)	\$36	8	16	81
146	15 th Line	From Road 88 To Road 92	3.1	100	G - Gravel (50mm)	\$36	8	16	82
147	15 th Line	From Road 92 To Road 96	3.1	100	G - Gravel (50mm)	\$36	8	16	82



Sect. No.	Road Name	From - To	Length (km)	AADT	Preliminary Improvement Type Recommendation	Cost (x1000)	Surface Condition	Structural Adequacy	Condition Rating
825	Road 88	From 29 th Line To 31 st Line	1.4	100	G - Gravel (50mm)	\$16	8	16	82
159	23 rd Line	From Road 92 To Road 96	3.1	50	G - Gravel (50mm)	\$36	8	16	80
204	33 rd Line	From Road 88 To Road 92	3.1	50	G - Gravel (50mm)	\$36	8	16	80
240	Zorra/East Zorra- Tavistock Line	From Road 68 To Road 74	1.6	150	G - Gravel (50mm)	\$18	8	17	84
47	Road 92	From 27 th Line To 29 th Line	0.8	800	Preventative Maintenance	-	10	19	89
230	43RD Line	From Road 92 To Road 96	3.1	75	G - Gravel (50mm)	\$36	8	17	82
149	21ST Line	From Road 60 To Road 62	1.4	75	G - Gravel (50mm)	\$16	8	17	82
150	21ST Line	From Road 62 To Road 64	1.4	75	G - Gravel (50mm)	\$16	8	17	82
151	21 st Line	From Road 64 To Road 66	1.4	75	G - Gravel (50mm)	\$16	8	17	82
178	27 th Line	From Road 78 To Road 84	3.1	75	G - Gravel (50mm)	\$36	8	16	82
211	35 th Line	From Road 84 To Road 88	3.1	75	G - Gravel (50mm)	\$36	8	16	82
305	Road 88	From Cobble Hills Road To 13 th Line	1.4	75	G - Gravel (50mm)	\$16	8	16	82
306	Road 88	From 13 th Line To 15 th Line	1.4	75	G - Gravel (50mm)	\$16	8	16	82
184	29 th Line	From Road 74 To Road 78	3.1	100	G - Gravel (50mm)	\$36	9	16	83
213	35 th Line	From Road 92 To Road 96	3.1	50	G - Gravel (50mm)	\$36	8	16	82
254	Road 62	From 15 th Line To 21 st Line	2.4	50	G - Gravel (50mm)	\$28	8	16	82



Sect. No.	Road Name	From - To	Length (km)	AADT	Preliminary Improvement Type Recommendation	Cost (x1000)	Surface Condition	Structural Adequacy	Condition Rating
264	Road 64	From 31 st Line To 33 rd Line	1.2	50	G - Gravel (50mm)	\$14	8	16	82
187	29 th Line	From Road 88 To Road 92	3.1	75	G - Gravel (50mm)	\$36	9	17	84
229	43 rd Line	From Road 88 To Road 92	3.1	50	G - Gravel (50mm)	\$36	8	17	83
59	Stanley St. N.	From Lot 1/2 To Road 68	0.6	800	Preventative Maintenance	-	8	16	92
78	Brock St	From Stanley St. To St. Patrick St.	0.8	400	Preventative Maintenance	-	6	16	91
61	George St.	From CPR ROW To Road 68	0.6	500	Preventative Maintenance	-	8	16	92
67	Washington	From Stanley St. To Allen Street	0.8	250	Preventative Maintenance	-	8	16	92
73	Stanley St. S.	From Banner Road To Road 68	0.8	800	Preventative Maintenance	-	9	17	95
76	Middleton	From Sloan Dr. To Road 68	1.1	450	Preventative Maintenance	-	9	17	95
95	Commissioners St.	From 35 th Line To Town Limit	1.9	1000	Preventative Maintenance	-	9	18	96
65	Mc Carty St.	From Stanley St. To Allen Street	0.8	300	Preventative Maintenance	-	9	17	95
81	Alison Rd.	From Stanley St. To Seldon	0.4	300	Preventative Maintenance	-	9	17	95
60	Church St.	From Mc Carty To Road 68	0.5	250	Preventative Maintenance	-	9	17	95
66	Byron St.	From Stanley St. To Allen Street	0.8	250	Preventative Maintenance	-	9	17	95
82	Seldon	From Stanley St. To Middleton	0.5	250	Preventative Maintenance	-	9	17	95
70	Finlayson Dr.	From Stanley St. To Stanley	0.5	200	Preventative Maintenance	-	9	17	95
79	Elizabeth St.	From Stanley St. To Middleton	0.4	200	Preventative Maintenance	-	9	17	95



Sect. No.	Road Name	From - To	Length (km)	AADT	Preliminary Improvement Type Recommendation	Cost (x1000)	Surface Condition	Structural Adequacy	Condition Rating
68	Delatre St. W	From Stanley St. To Allen Street	0.8	150	Preventative Maintenance	-	9	17	95
77	Andrew St.	From Brock St. To Dundas St. W	0.1	150	Preventative Maintenance	-	9	17	95
90	John St.	From Ross To Sutherland	0.7	250	Preventative Maintenance	-	9	18	96
71	Conway Ct.	From Turning Circle To Stanley	0.2	75	Preventative Maintenance	-	9	17	95
72	Minler Rd.	From Turning Circle To Finlayson	0.2	75	Preventative Maintenance	-	9	17	95
74	Pamela Ct.	From Alison To Turning Circle	0.2	75	Preventative Maintenance	-	9	17	95
88	St. Andrews St	From 37 th Line To Thames	0.4	200	Preventative Maintenance	-	9	18	96
75	Boyd Blvd.	From Sloan Dr. To Sloan Dr.	0.4	400	Preventative Maintenance	-	10	19	99
92	Elgin St.	From CPR ROW To John	0.5	300	Preventative Maintenance	-	10	19	99
93	Argyle St.	From Hallady To John	0.6	200	Preventative Maintenance	-	10	19	99
80	Linda Lane	From Stanley 15 th Line To Boyd Bvld.	0.4	175	Preventative Maintenance	-	10	19	99
87	Union St.	From Dead End At West To 37 th Line	0.3	150	Preventative Maintenance	-	10	19	99
94	Thames St.	From St. Andrews To Commissions	0.1	150	Preventative Maintenance	-	10	19	99
96	Sutherland St.	From Commissions To John	0.1	150	Preventative Maintenance	-	10	19	99
85	James St.	From Dead End At West To 37 th Line	0.2	125	Preventative Maintenance	-	10	19	99
86	Kincardine St.	From 37 th Line To Argyle St.	0.2	125	Preventative Maintenance	-	10	19	99



Sect. No.	Road Name	From - To	Length (km)	AADT	Preliminary Improvement Type Recommendation	Cost (x1000)	Surface Condition	Structural Adequacy	Condition Rating
84	Hallady St.	From 37 th Line To Argyle St.	0.2	100	Preventative Maintenance	-	10	19	99
89	Wallace Crescent	From Commissions To Commissions	0.2	100	Preventative Maintenance	-	10	19	99
91	Ross St.	From Road 80 To John	0.2	100	Preventative Maintenance	-	10	19	99
83	Sloan	From 15th Line To Middleton	0.7	400	Preventative Maintenance	-	10	20	100

Notes:

Priorities in descending order. The higher the priority rating the greater the need.
 Rehabilitation strategy to be confirmed by geotechnical investigations at detail design.
 Costing is zero for roads within the network but maintained by others (i.e. boundary roads).



6.3 Preservation Management

Preservation techniques seal the surface as to prevent water infiltration into the granular base. Route and Seal is used on HCB pavements to seal individual cracks. Slurry Seal / Microsurfacing is used on LCB and HCB pavements to seal large areas, although wide / active cracks will reflect through the treatment. An annual preservation management budget has been estimated as follows:

<u>Cracksealing</u>

- 122.7 km of paved roads (HCB).
- Assume that cracksealing will be applied, on average, once per resurfacing cycle.
- Annual cracksealing of 6.1km / year
- Annual budget \$24,400 (6.1 km x \$4,000 / km Cracksealing).

<u>Slurry Seal / Microsurfacing</u>

- 122.7 km of paved roads (HCB).
- 7.8 km of surface treated roads (LCB & ICB).
- Assume that slurry seal / microsurfacing will be applied, on average, once per resurfacing cycle.
- 7.2 km of road to preserve per year (6.1 km HCB and 1.1 km of LCB).
- Annual budget \$146,160 (7.2 km x \$20,000 / km Slurry Sealing / Microsurfacing).

6.4 Road Maintenance

Preventative road and roadside maintenance is critical to prolonging the useful service life of a road and maximizing the capital investment. A continuous road and roadside maintenance program is recommended to reduce the road degradation rates. Ditch cleanout and clearing of vegetation from the right-of-way should be carried out on a regular basis. This can either be accomplished through dedicated internal Township forces or sub-contracting to private contractors. Consideration may be given to a dedicated capital program of ditch cleanout and clearing, to ensure resources are

6.5 Replacement Cost

In conjunction with this Road Needs Study Report, a replacement cost for the road asset was calculated based strictly on roadbed materials i.e. sub-base, base and surface. Road design standards noted in **Table 8** were used to estimate the existing depth of road bed materials for the purpose of the replacement cost calculation.

The total replacement cost for the Township's road infrastructure is approximately \$68.0 M.

Note this cost represents the theoretical road bed materials costs only and does not include items such as removal of the existing road bed, installation of signs, pavement markings, lighting, drainage infrastructure, property etc.



7.0 Summary

D.M. Wills Associates (Wills) undertook a review of the Township of Zorra's (Township) existing road network to assess its physical condition and confirm various road attributes. Data collected as a result of the field review was used to develop a prioritized listing of the road network needs based primarily on condition and traffic volumes.

Wills undertook the field study in July of 2019. A visual assessment of each road within the Township was undertaken to assess the current condition of the road.

Two primary indicators of the relative health of a road are the structural adequacy and surface condition ratings. The current average structural adequacy rating for the Township's road network is 14.8/20. The current average surface condition rating for the Township's road network is 7.7/10.

4% (~18 km) of the road network has a Structural "NOW" need, 4% (~20 km) has a Structural "1-5" year need, and 6% (~26 km) of the road network has a Structural "6-10" year need.

Preservation Management

In addition to addressing currently deficient roads (i.e. capital reconstruction), a dedicated preservation management approach is required, **and perhaps even more importantly**, to "keep the good roads good"; the fundamental principle being that it costs much less to maintain a good road than it does to let it fail and then reconstruct it, from a life cycle cost perspective. Ultimately, the goal of preservation management is to extend the useful life of a road and road network, maximizing the municipality's investment over the road life-cycle.

Road resurfacing is an effective way of extending the overall life of the pavement structure and therefore a road resurfacing program is highly recommended. Roads with a structural adequacy of 12/20 or greater are included as candidates for potential resurfacing. Preliminary recommendations and prioritization for road resurfacing are based on condition rating and traffic demands on each road section, as per the Inventory Manual. A road with higher traffic volumes and fair structural adequacy score, in an attempt to intervene and extend the life of the road before it deteriorates to a level that can no longer be resurfaced (i.e. more expensive reconstruction is required). Specific resurfacing treatment recommendations must be assessed through further field investigation and detail design effort, prior to selecting and implementing the resurfacing strategy.

Based on typical degradation rates for gravel roads, surface treatment, and hot mix, a total resurfacing program, (hot mix, surface treatment and gravel) is estimated at \$3,134,550 per year.



Further to the recommendations above with respect to resurfacing, it is also recommended that regular maintenance in the form of roadside ditch cleanout and clearing be undertaken as a critical component to preservation management in order to extend the useful service life of the existing roads.

Capital Improvements

Preliminary recommendations and prioritization for planned capital improvements i.e. reconstruction, have been developed based on the condition rating and traffic demands on each road section, as per the Inventory Manual. Those roads identified as having a "NOW" or 1 - 5 year need have been included in the capital improvement plan for reconstruction.

A total length of 37.9 km of roads were identified as having structural needs in the "NOW," or 1 - 5 year periods. The estimated cost to improve these roads is approximately \$ 11.6 M.

An additional length of approximately 29.3 km of road is identified as having inadequate surface widths. Generally, provided no operational or safety concerns are identified, roads with surface width deficiencies are typically addressed / considered at the next full reconstruction cycle. All roads currently meet the minimum tolerable standard for surface type, based on the Inventory Manual methodology.

The time of inspection plays a significant role in assessing a road's condition. Certain deficiencies, particularly for gravel roads, are only obvious during the "spring break-up" period. By midsummer, any evidence to suggest these deficiencies may have disappeared due to regular grading and grooming activities and general drying of the roadbed. The field work for this study was carried out in July 2019, by which time of "spring break-up" was not evident.

We trust the above and attached information will be of benefit to the Township and appreciate the opportunity to assist the Township in developing its road improvement plan.

Respectfully submitted,

Eric St. Pierre, P.Eng Transportation Engineer

ESP/TK/ms

Turner Kuhlmeyer, E.I.T Transportation E.I.T.



Statement of Limitations

This report has been prepared by D.M. Wills Associates on behalf of the Township of Zorra. The conclusions and recommendations in this report are based on available background documentation and discussions with applicable Township staff at the time of preparation.

The report is intended to document the 2019 Roads Needs Study Report findings and assist the Township in developing budgetary plans for investment into their road network.

Any use which a third party makes of this report, other than as a Road Needs Study Report is the responsibility of such third parties. D.M. Wills Associates Limited accepts no responsibility for damages, if any, suffered by a third party as a result of decisions made or action taken based on using this report for purposes other than as a summary of the 2019 Road Needs Study Report findings.

Appendix A

Unit Price Form

ROAD IMPROVEMENT COSTS Township of Zorra

Unit Costs	Units	Unit Cost	1	
Granular A	UTIILS +	\$10.00		
Granular B	l +	\$10.00 \$7.00		
Hot Mix	۱ +	\$135.00		
Earth Excavation	ر m3	\$135.00		
	m2	\$15.00 \$6.00		
Asphalt Removal				
Asphalt Removal - Partial Depth	m2	\$3.00		
Removal of Concrete Curb & Gutter	m	\$20.00		
Concrete Curb & Gutter	m	\$133.50		
In-Place Full Depth Reclamation	m2	\$4.00		
Surface Treatment - Single	m2	\$3.50		
Surface Treatment - Double	m2	\$7.00		
Granular A Conversion	2.2	t/m3		
	2.2			
Granular B Conversion	2	t/m3		
Hot Mix Conversion	2.45	t/m3		
Gravel (50mm)				
	Width -	Depth -	Conversion	
Item	m	mm	Factor	Unit
Granular A	7.0	75	2.2	t
	-			
Frost Heave Treatment				
Item	Width - m	Depth - mm	Conversion Factor	Unit

ltem	Width - m	Depth - mm	Conversion Factor	Unit	Quantity	Unit Cost	Cost/50m Digout (x 1000)
Earth Excavation	8.0	800		m3	320	\$15.00	\$ 5
Granular A	7.0	150	2.2	t	115.5	\$10.00	\$ 1
Granular B	8.0	650	2	t	520	\$7.00	\$ 4
						FT	10

Cost/km

(x 1000) ⇒ 12 12

(per Kilometre)

\$

Quantity

1155

Unit Cost

\$10.00

G

Surface Treatment - Rural/Semi Urbar	ı - Single	[ST1]							
Item	Width - m	Depth - mm	Conversion Factor	Unit	Quantity	Unit Cost		t/km 1000)	
Surface Treatment - Single (Overlay)	7.0			m2	7000	\$3.50	\$	25	
						ST1	2	25	(per Kilometre)

Surface Treatment - Rural/Semi Urba	n - Doubl	e [ST2]						
Item	Width - m	Depth - mm	Conversion Factor	Unit	Quantity	Unit Cost	Cost/kr (x 1000	
Surface Treatment - Double (Overlay)	7.0			m2	7000	\$7.00	\$ 4	9
						ST2	49	(per Kilometre)

ltem	Width - m	Depth - mm	Conversion Factor	Unit	Crossfall Correction	Quantity	Unit Cost		t/km 000)	
Surface Treatment - Double	7.0			m2		7000	\$7.00	\$	49	
Removal Asphalt Pavement	7.0	16		m2		7000	\$6.00	\$	42	
							ST2R	ç	91	(per Kilometr

Surface Treatment - Rural/Semi Urban	- Doubl	e with Gr	anular Base	[ST2A]				
ltem	Width - m	Depth - mm	Conversion Factor	Unit	Crossfall Correction	Quantity	Unit Cost	 st/km 1000)
urface Treatment - Double	7.0			m2		7000	\$7.00	\$ 49
Granular A	7.0	150	2.2	t		2310	\$10.00	\$ 23
							ST2A	72

Surface Treatment - Rural/Semi Urb	an - Doubl	e with Pu	Iverization ar	nd Granu	ular Base [ST	2PA]			
ltem	Width - m	Depth - mm	Conversion Factor	Unit	Crossfall Correction	Quantity	Unit Cost		st/km 1000)
Surface Treatment - Double	7.0			m2		7000	\$7.00	\$	49
Granular A	7.0	150	2.2	t		2310	\$10.00	\$	23
Pulverizing	7.0			m2		7000.0	\$4.00	\$	28
Vinor Items @ 25%					-			\$	7
							ST2PA	1	07

Surface Treatment - Rural/Semi Urba	n - Widen	ning and	Double with	Pulveriza	tion and Gra	anular Base	e [ST2PAW]			
ltem	Width - m	Depth - mm	Conversion Factor	Unit	Crossfall Correction	Quantity	Unit Cost		st/km 1000)	
Surface Treatment - Double	7.0			m2		7000	\$7.00	\$	49	
Granular A	7.0	150	2.2	t		2310	\$10.00	\$	23	
Pulverizing	7.0			m2		7000.0	\$4.00	\$	28	
Earth Excavation	2	450		m3		900	\$15.00	\$	14	
Granular B	1	450	2	t		900	\$7.00	\$	6	
Minor Items @ 25%						r		\$	12	
							ST2PAW		132	(per Kilometre)
Resurfacing - Rural/Semi Urban Singl	e Lift Ove	rlay [RO1]							
ltem	Width - m	Depth - mm	Conversion Factor	Unit	Crossfall Correction	Quantity	Unit Cost		st/km 1000)	
11 - 4 B 41.					**	4.41	¢125.00		-	
Hot Mix Granular A	3 1.5	50 50	2.45 2.2	t t	74	441 165	\$135.00 \$10.00	\$ \$	60 2	
Vinor Items @ 15%	1.5	50	2.2	l		105	\$10.00	.⊅ \$	- 2	
	J]	RO1	· ·	70	(per Lane Kilometre)
Resurfacing - Rural/Semi Urban - Dou	uble Lift O	verlay [R	02]	1	0			1		
Item	Width - m	Depth - mm	Conversion Factor	Unit	Crossfall Correction	Quantity	Unit Cost		st/km 1000)	
Hot Mix	3	90	2.45	t	66	728	\$135.00	\$	98	
Granular A	1.5	90	2.2	t		297	\$10.00	\$	3	
Minor Items @ 15%								\$	15	
							RO2		116	(per Lane Kilometre)
Resurfacing - Urban - Single Lift Mill a	nd Pave	[RMP1]								
ltem	Width - m	Depth - mm	Conversion Factor	Unit	Crossfall Correction	Quantity	Unit Cost		ost/km 1000)	
Hot Mix	4.25	50	2.45	t		521	\$135.00	\$	70	
Remove Curb and Gutter	1							-		
CHOVE CUID AND GULLER				m		200	\$20.00	\$	4.00	
				m m		200 200	\$20.00 \$133.50	\$ \$	4.00 26.70	
Curb and Gutter - 20% Milling	4.25							\$ \$	26.70 12.75	
Curb and Gutter - 20%	4.25			m		200	\$133.50 \$3.00	\$ \$	26.70 12.75 28	(
Curb and Gutter - 20% Milling	4.25			m		200	\$133.50	\$ \$	26.70 12.75	(per Lane Kilometre)
Curb and Gutter - 20% Milling Minor Items @ 25%	<u>]</u>	e [RMP2]		m		200	\$133.50 \$3.00	\$ \$	26.70 12.75 28	(per Lane Kilometre)
Curb and Gutter - 20% Milling Minor Items @ 25%	<u>]</u>	e [RMP2] Depth - mm	Conversion Factor	m	Crossfall Correction	200	\$133.50 \$3.00	\$ \$ \$ <i>Co</i>	26.70 12.75 28	(per Lane Kilometre)
Curb and Gutter - 20% Milling Minor Items @ 25% Resurfacing - Urban - Double Lift Mill Item	and Pave Width -	Depth -		m m2		200 4250	\$133.50 \$3.00 RMP1	\$ \$ \$ <i>Co</i>	26.70 12.75 28 142	(per Lane Kilometre)
Curb and Gutter - 20% Milling Minor Items @ 25% Resurfacing - Urban - Double Lift Mill <i>Item</i> Hot Mix	and Pave Width - m	Depth - mm	Factor	m m2 <i>Unit</i>		200 4250 <i>Quantity</i>	\$133.50 \$3.00 RMP1 Unit Cost	\$ \$ \$ <i>Co</i> (x	26.70 12.75 28 142 est/km 1000)	(per Lane Kilometre)
Curb and Gutter - 20% Milling Minor Items @ 25% Resurfacing - Urban - Double Lift Mill <i>Item</i> Hot Mix Remove Curb and Gutter Curb and Gutter - 20%	and Pave Width - m 4.25	Depth - mm	Factor	m m2 Unit t m m		200 4250 <i>Quantity</i> 937 200 200	\$133.50 \$3.00 RMP1 <i>Unit Cost</i> \$135.00 \$20.00 \$133.50	\$ \$ \$ <i>Co</i> (x \$	26.70 12.75 28 142 sst/km 1000) 127 4.00 26.70	(per Lane Kilometre)
Curb and Gutter - 20% Milling Minor Items @ 25% Resurfacing - Urban - Double Lift Mill <i>Item</i> Hot Mix Remove Curb and Gutter Curb and Gutter - 20% Milling	and Pave Width - m	Depth - mm	Factor	m m2 <i>Unit</i> t m		200 4250 <i>Quantity</i> 937 200	\$133.50 \$3.00 RMP1 <i>Unit Cost</i> \$135.00 \$20.00	\$ \$ \$ Co (x \$ \$ \$ \$	26.70 12.75 28 142 est/km 1000) 127 4.00 26.70 12.75	(per Lane Kilometre)
Curb and Gutter - 20% Milling Minor Items @ 25% Resurfacing - Urban - Double Lift Mill <i>Item</i> Hot Mix Remove Curb and Gutter Curb and Gutter - 20%	and Pave Width - m 4.25	Depth - mm	Factor	m m2 Unit t m m		200 4250 <i>Quantity</i> 937 200 200	\$133.50 \$3.00 RMP1 <i>Unit Cost</i> \$135.00 \$20.00 \$133.50 \$3.00	\$ \$ \$ Co (X \$ \$ \$ \$ \$ \$	26.70 12.75 28 142 st/km 1000) 127 4.00 26.70 12.75 42	
Curb and Gutter - 20% Milling Minor Items @ 25% Resurfacing - Urban - Double Lift Mill <i>Item</i> Hot Mix Remove Curb and Gutter Curb and Gutter - 20% Milling	and Pave Width - m 4.25	Depth - mm	Factor	m m2 Unit t m m		200 4250 <i>Quantity</i> 937 200 200	\$133.50 \$3.00 RMP1 <i>Unit Cost</i> \$135.00 \$20.00 \$133.50	\$ \$ \$ Co (X \$ \$ \$ \$ \$ \$	26.70 12.75 28 142 est/km 1000) 127 4.00 26.70 12.75	(per Lane Kilometre) (per Lane Kilometre)
Curb and Gutter - 20% Milling Minor Items @ 25% Resurfacing - Urban - Double Lift Mill <i>Item</i> Hot Mix Remove Curb and Gutter Curb and Gutter - 20% Milling Minor Items @ 25%	and Pave Width - 4.25 4.25	Depth - mm 90	Factor	m m2 Unit t m m		200 4250 <i>Quantity</i> 937 200 200	\$133.50 \$3.00 RMP1 <i>Unit Cost</i> \$135.00 \$20.00 \$133.50 \$3.00	\$ \$ \$ Co (X \$ \$ \$ \$ \$ \$	26.70 12.75 28 142 st/km 1000) 127 4.00 26.70 12.75 42	
Curb and Gutter - 20% Milling Minor Items @ 25% Resurfacing - Urban - Double Lift Mill <i>Item</i> Hot Mix Remove Curb and Gutter Curb and Gutter - 20% Milling Minor Items @ 25%	and Pave Width - m 4.25 4.25	Depth - mm 90 	Factor 2.45	m m2 Unit t m m	Correction	200 4250 <i>Quantity</i> 937 200 200	\$133.50 \$3.00 RMP1 <i>Unit Cost</i> \$135.00 \$20.00 \$133.50 \$3.00	\$ \$ \$ \$ \$ \$ \$ \$ \$ \$ \$ \$ \$ \$ \$ \$ \$ \$ \$	26.70 12.75 28 142 55//km 1000) 127 4.00 26.70 12.75 42 212 212	
Curb and Gutter - 20% Milling Minor Items @ 25% Resurfacing - Urban - Double Lift Mill <i>Item</i> Hot Mix Remove Curb and Gutter Curb and Gutter - 20% Milling Minor Items @ 25% Pulverize and Pave One Lift [PP1] Rura <i>Item</i>	and Pave Width - m 4.25 4.25	Depth - mm 90 	Factor 2.45	m m2 Unit t m m2 Unit	Correction	200 4250 <i>Quantity</i> 937 200 200 4250 <i>Quantity</i>	\$133.50 \$3.00 RMP1 <i>Unit Cost</i> \$135.00 \$20.00 \$133.50 \$3.00 RMP2 <i>Unit Cost</i>	\$ \$ \$ \$ \$ \$ \$ \$ \$ \$ \$ \$ \$ \$ \$ \$ \$ \$ \$	26.70 12.75 28 142 142 142 142 142 127 4.00 26.70 12.75 42 212 212	
Curb and Gutter - 20% Milling Minor Items @ 25% Resurfacing - Urban - Double Lift Mill <i>Item</i> Hot Mix Remove Curb and Gutter Curb and Gutter - 20% Milling Minor Items @ 25% Pulverize and Pave One Lift [PP1] Rura <i>Item</i> Hot Mix	And Pave Width - m 4.25 4.25	rban Depth - mm 90 	Factor 2.45 Conversion Factor 2.45	m m2 Unit t m m2 Unit t	Correction	200 4250 <i>Quantity</i> 937 200 200 4250 4250	\$133.50 \$3.00 RMP1 <i>Unit Cost</i> \$135.00 \$20.00 \$133.50 \$3.00 RMP2 <i>Unit Cost</i> \$135.00	\$ \$ \$ \$ \$ \$ \$ \$ \$ \$ \$ \$ \$ \$ \$ \$ \$ \$ \$	26.70 12.75 28 142 142 142 142 142 127 4.00 26.70 12.75 42 212 212 12.75 42 212 50	
Curb and Gutter - 20% Milling Minor Items @ 25% Resurfacing - Urban - Double Lift Mill <i>Item</i> Hot Mix Remove Curb and Gutter Curb and Gutter - 20% Milling Minor Items @ 25% Pulverize and Pave One Lift [PP1] Rura <i>Item</i> Hot Mix Granular A	and Pave Width - m 4.25 4.25 1/Semi-U Width - m 3 1.5	Depth - 90 90 Image: second seco	Factor 2.45 Conversion Factor 2.45	m m2 Unit t m m2 Unit t t	Correction	200 4250 <i>Quantity</i> 937 200 200 4250 4250 <i>Quantity</i> 367.5 165	\$133.50 \$3.00 RMP1 <i>Unit Cost</i> \$135.00 \$20.00 \$133.50 \$3.00 RMP2 <i>Unit Cost</i> \$135.00 \$10.00	\$ \$ \$ \$ \$ \$ \$ \$ \$ \$ \$ \$ \$ \$ \$ \$ \$ \$ \$	26.70 12.75 28 142 142 142 142 142 127 4.00 26.70 12.75 42 212 212 12.75 42 212 212	
Curb and Gutter - 20% Milling Minor Items @ 25% Resurfacing - Urban - Double Lift Mill <i>Item</i> Hot Mix Remove Curb and Gutter Curb and Gutter - 20% Milling Minor Items @ 25% Pulverize and Pave One Lift [PP1] Rura <i>Item</i> Hot Mix Granular A Pulverize	And Pave Width - m 4.25 4.25	Depth - 90 90 Image: second seco	Factor 2.45 Conversion Factor 2.45	m m2 Unit t m m2 Unit t	Correction	200 4250 <i>Quantity</i> 937 200 200 4250 4250	\$133.50 \$3.00 RMP1 <i>Unit Cost</i> \$135.00 \$20.00 \$133.50 \$3.00 RMP2 <i>Unit Cost</i> \$135.00	\$ \$ \$ \$ \$ \$ \$ \$ \$ \$ \$ \$ \$ \$ \$ \$ \$ \$ \$	26.70 12.75 28 142 142 142 142 142 127 4.00 26.70 12.75 42 212 212 12.75 42 212 50	
Curb and Gutter - 20% Milling Minor Items @ 25% Resurfacing - Urban - Double Lift Mill <i>Item</i> Hot Mix Remove Curb and Gutter Curb and Gutter - 20% Milling Minor Items @ 25% Pulverize and Pave One Lift [PP1] Rura <i>Item</i> Hot Mix Granular A Pulverize	and Pave Width - m 4.25 4.25 1/Semi-U Width - m 3 1.5	Depth - 90 90 Image: second seco	Factor 2.45 Conversion Factor 2.45	m m2 Unit t m m2 Unit t t	Correction	200 4250 <i>Quantity</i> 937 200 200 4250 4250 <i>Quantity</i> 367.5 165	\$133.50 \$3.00 RMP1 <i>Unit Cost</i> \$135.00 \$20.00 \$133.50 \$3.00 RMP2 <i>Unit Cost</i> \$135.00 \$10.00	\$ \$ \$ \$ \$ \$ \$ \$ \$ \$ \$ \$ \$ \$ \$ \$ \$ \$ \$	26.70 12.75 28 142 142 142 142 127 4.00 26.70 12.75 42 212 212 55/km 1000) 50 2 12.00	
Curb and Gutter - 20% Milling Minor Items @ 25% Resurfacing - Urban - Double Lift Mill Item Hot Mix Remove Curb and Gutter Curb and Gutter - 20% Milling Minor Items @ 25% Pulverize and Pave One Lift [PP1] Rura Item Hot Mix Granular A Pulverize Minor Items @ 25%	and Pave Width - m 4.25 4.25 4.25 1/Semi-U Width - m 3 1.5 3	Depth - 90 90 rban Depth - mm 50 50	Factor 2.45 Conversion Factor 2.45	m m2 Unit t m m2 Unit t t	Correction	200 4250 <i>Quantity</i> 937 200 200 4250 4250 <i>Quantity</i> 367.5 165	\$133.50 \$3.00 RMP1 <i>Unit Cost</i> \$135.00 \$20.00 \$133.50 \$3.00 RMP2 <i>Unit Cost</i> \$135.00 \$10.00 \$4.00	\$ \$ \$ \$ \$ \$ \$ \$ \$ \$ \$ \$ \$ \$ \$ \$ \$ \$ \$	26.70 12.75 28 142 st/km 1000) 127 4.00 26.70 12.75 42 212 212 55/km 1000) 50 2 12.00 16	(per Lane Kilometre)
Curb and Gutter - 20% Milling Minor Items @ 25% Resurfacing - Urban - Double Lift Mill <i>Item</i> Hot Mix Remove Curb and Gutter Curb and Gutter - 20% Milling Minor Items @ 25% Pulverize and Pave One Lift [PP1] Rura <i>Item</i> Hot Mix Granular A Pulverize Minor Items @ 25%	and Pave Width - m 4.25 4.25 4.25 1/Semi-U Width - m 3 1.5 3	Depth - 90 90 rban Depth - mm 50 50	Factor 2.45 Conversion Factor 2.45	m m2 Unit t m m2 Unit t t	Correction	200 4250 <i>Quantity</i> 937 200 200 4250 4250 <i>Quantity</i> 367.5 165	\$133.50 \$3.00 RMP1 <i>Unit Cost</i> \$135.00 \$20.00 \$133.50 \$3.00 RMP2 <i>Unit Cost</i> \$135.00 \$10.00 \$4.00	\$ \$ \$ \$ \$ \$ \$ \$ \$ \$ \$ \$ \$ \$ \$ \$ \$ \$ \$	26.70 12.75 28 142 st/km 1000) 127 4.00 26.70 12.75 42 212 212 55/km 1000) 50 2 12.00 16	(per Lane Kilometre)
Curb and Gutter - 20% Milling Minor Items @ 25% Resurfacing - Urban - Double Lift Mill <i>Item</i> Hot Mix Remove Curb and Gutter Curb and Gutter - 20% Milling Minor Items @ 25% Pulverize and Pave One Lift [PP1] Rura <i>Item</i> Hot Mix Granular A Pulverize Minor Items @ 25%	and Pave Width - m 4.25 4.25 4.25 1/Semi-U Width - m 3 1.5 3	Depth - 90 90 rban Depth - mm 50 50	Factor 2.45 Conversion Factor 2.45	m m2 Unit t m m2 Unit t t	Correction	200 4250 <i>Quantity</i> 937 200 200 4250 4250 <i>Quantity</i> 367.5 165	\$133.50 \$3.00 RMP1 <i>Unit Cost</i> \$135.00 \$20.00 \$133.50 \$3.00 RMP2 <i>Unit Cost</i> \$135.00 \$10.00 \$4.00	\$ \$ \$ \$ \$ \$ \$ \$ \$ \$ \$ \$ \$ \$ \$ \$ \$ \$ \$	26.70 12.75 28 142 st/km 1000) 127 4.00 26.70 12.75 42 212 212 55/km 1000) 50 2 12.00 16	(per Lane Kilometre)
Curb and Gutter - 20% Milling Minor Items @ 25% Resurfacing - Urban - Double Lift Mill <i>Item</i> Hot Mix Remove Curb and Gutter Curb and Gutter - 20% Milling Minor Items @ 25% Pulverize and Pave One Lift [PP1] Rura <i>Item</i> Hot Mix Granular A Pulverize Minor Items @ 25% Pulverize and Pave Two Lifts [PP2] Rura <i>Item</i>	And Pave Width - m 4.25 4.25 4.25 4.25 4.25 4.25 4.25 3 1.5 3 3 1.5 3 3 1.5 3	rban Depth - mm 90 rban Depth - 50 50 50	Factor 2.45 Conversion Factor 2.45 2.2 Conversion	m m2 Unit t m m2 Unit t t t m2	Crossfall Crossfall	200 4250 937 200 200 4250 4250 0 0 0 0 0 0 0 0 0 0 0 0 0 0 0 0 0 0	\$133.50 \$3.00 RMP1 <i>Unit Cost</i> \$135.00 \$20.00 \$133.50 \$3.00 RMP2 <i>Unit Cost</i> \$135.00 \$10.00 \$4.00 PP1	\$ \$ \$ \$ \$ \$ \$ \$ \$ \$ \$ \$ \$ \$ \$ \$ \$ \$ \$	26.70 12.75 28 142 st/km 1000) 127 4.00 26.70 12.75 42 212 st/km 1000) 50 2 12.00 16 79 st/km	(per Lane Kilometre)
Curb and Gutter - 20% Milling Minor Items @ 25% Resurfacing - Urban - Double Lift Mill Item Hot Mix Remove Curb and Gutter Curb and Gutter - 20% Milling Minor Items @ 25% Pulverize and Pave One Lift [PP1] Rura Item Hot Mix Granular A Pulverize Minor Items @ 25% Pulverize and Pave Two Lifts [PP2] Rura Item Hot Mix	and Pave Width - m 4.25 4.25 4.25 4.25 4.25 3 1/Semi-U Width - m 3 1.5 3 1.5	rban Depth - mm 90 	Factor 2.45 Conversion Factor 2.45 2.2 Conversion Factor	m m2 Unit t m m2 Unit t t t t Unit	Crossfall Crossfall	200 4250 937 200 200 4250 4250 367.5 165 3000	\$133.50 \$3.00 RMP1 Unit Cost \$135.00 \$20.00 \$133.50 \$3.00 RMP2 Unit Cost \$135.00 \$10.00 \$4.00 PP1 Unit Cost	\$ \$ \$ \$ \$ \$ \$ \$ \$ \$ \$ \$ \$ \$ \$ \$ \$ \$ \$	26.70 12.75 28 142 st/km 1000) 127 4.00 26.70 12.75 42 212 212 50 20 16 79 50 20 16 79 50 89 3	(per Lane Kilometre)
Curb and Gutter - 20% Milling Minor Items @ 25% Resurfacing - Urban - Double Lift Mill <i>Item</i> Hot Mix Remove Curb and Gutter Curb and Gutter - 20% Milling Minor Items @ 25% Pulverize and Pave One Lift [PP1] Rura <i>Item</i> Hot Mix Granular A Pulverize Minor Items @ 25% Pulverize and Pave Two Lifts [PP2] Rura <i>Item</i> Hot Mix Granular A Pulverize and Pave Two Lifts [PP2] Rura <i>Item</i> Hot Mix Granular A Pulverize	and Pave Width - m 4.25 4.55 4.	Depth - mm 90 90 90 Irban Depth - mm 50 50 John - mm 90 Irban Depth - mm 90	Factor 2.45 Conversion Factor 2.45 2.2 Conversion Factor 2.45	m m2 Unit t m m2 Unit t t t t Unit	Crossfall Crossfall	200 4250 937 200 200 4250 4250 367.5 165 3000	\$133.50 \$3.00 RMP1 Unit Cost \$135.00 \$20.00 \$133.50 \$3.00 RMP2 Unit Cost \$135.00 \$10.00 \$4.00 PP1 Unit Cost \$135.00	\$ \$ \$ \$ \$ \$ \$ \$ \$ \$ \$ \$ \$ \$ \$ \$ \$ \$ \$	26.70 12.75 28 142 st/km 1000) 127 4.00 26.70 12.75 42 212 212 55/km 1000) 50 2 12.00 16 79 89 3 12	(per Lane Kilometre)
Curb and Gutter - 20% Milling Minor Items @ 25% Resurfacing - Urban - Double Lift Mill Item Hot Mix Remove Curb and Gutter Curb and Gutter - 20% Milling Minor Items @ 25% Pulverize and Pave One Lift [PP1] Rura Item Hot Mix Granular A Pulverize Minor Items @ 25% Pulverize and Pave Two Lifts [PP2] Rura Item Hot Mix Granular A	and Pave Width - m 4.25 4.25 4.25 4.25 4.25 3 1/Semi-U Width - m 3 1.5 3 1.5	Depth - mm 90 90 90 Irban Depth - mm 50 50 John - mm 90 Irban Depth - mm 90	Factor 2.45 Conversion Factor 2.45 2.2 Conversion Factor 2.45	m m2 Unit t m m2 Unit t t t t t	Crossfall Crossfall	200 4250 937 200 200 4250 4250 4250 4250 4250 4250 4	\$133.50 \$3.00 RMP1 Unit Cost \$135.00 \$20.00 \$133.50 \$3.00 \$133.50 \$3.00 RMP2 Unit Cost \$135.00 \$10.00 \$4.00 PP1 Unit Cost \$135.00 \$10.00 \$10.00	\$ \$ \$ \$ \$ \$ \$ \$ \$ \$ \$ \$ \$ \$ \$ \$ \$ \$ \$	26.70 12.75 28 142 st/km 1000) 127 4.00 26.70 12.75 42 212 212 50 20 16 79 50 20 16 79 50 89 3	(per Lane Kilometre)

Semi-luban. Resurfacing and Widening. Residential Single LB Weeking Constant Constant Constant Const											
nem m m m m m m Constant Quality Quality <td></td> <td>T T</td> <td>1</td> <td></td> <td></td> <td>Crossfall</td> <td></td> <td></td> <td>Cost/km</td> <td></td>		T T	1			Crossfall			Cost/km		
Granutar A 5 150 2.2 1 960 510.00 5 737 Ret MA 8 50 2.4 1 9400 37.00 5 737 Ret MA 8 50 2.4 1 9401 37.00 5 737 Ming 4 5 2.4 1 9400 37.00 5 737 Ming 1 1 1 1 1 1 200 35.00 5 717 Meer Im Origination Conversion Im Conversion Conversion 1 1200 5 5 75 Granutar B 3 205 2.4 1 230 30.0 5 75 Granutar B 3 205 2.4 1 230 130.0 5 75 Granutar B 3 205 2.4 3.00 310.0 5 75 Granutar B Ming	ltem				Unit	Correction	Quantity	Unit Cost			
Granutar A 5 150 2.2 1 960 510.00 5 737 Ret MA 8 50 2.4 1 9400 37.00 5 737 Ret MA 8 50 2.4 1 9401 37.00 5 737 Ming 4 5 2.4 1 9400 37.00 5 737 Ming 1 1 1 1 1 1 200 35.00 5 717 Meer Im Origination Conversion Im Conversion Conversion 1 1200 5 5 75 Granutar B 3 205 2.4 1 230 30.0 5 75 Granutar B 3 205 2.4 1 230 130.0 5 75 Granutar B 3 205 2.4 1 230 130.0 5 75 Granutar B Min	Earth Excavation	2	600		m3		1200	\$15.00	\$ 18		
Granuar III IS 450 2 1 4500 97.00 5 350 Miling 4 0 1 190 1700 513.00 5 150 Miling 4 0 1 190 13.00 5 150 Miling 4 0 0 m2 4000 13.00 5 150 Miling 4 0 0 m2 100 13.00 5 150 Commercial and Industial (Double UII Widening) 5 100 12.00 13.00 5 120 Granuar A 3 150 2.2 1 1600 5.00 1.00 5 120 Unite form or 25% - - 126.00 5.00 1.00 5 120 Unite form or 25% - 1 1260 Constall 1000 5.00 1.00 5 100 Granuar B 1 600 2.0 1 1000				2.2							
Ming Ming <th< td=""><td>Granular B</td><td>5</td><td>450</td><td></td><td>t</td><td></td><td></td><td></td><td>\$ 32</td><td></td></th<>	Granular B	5	450		t				\$ 32		
Margi Rums 9 27%. N I <thi< th=""> <thi< th=""> <thi< th=""></thi<></thi<></thi<>	Hot Mix	8	50	2.45	t	196	1176	\$135.00	\$ 159		
Rv1 296 (widening one side) Commercial and Industrial (Double UF Widening) $Parth Conversion Quantity Varth Conversion Conversion Conversion Quantity Varth Conversion Conversion Conversion$		4			m2		4000	\$3.00	\$ 12		
Image: Second and Industrial (Double Uit Widening) Conversion factor Unit Concection Conversion (Unit Concection Conversion (Conversion <	Minor Items @ 25%										
Item With Depin Conversion nm Unit Conversion Conversion Quantity Unit Cost Conversion (100) Unit Cost Conversion (100) Conversion Convers								RW1	296	(widening one side)	
Item Item Factor Oth Correction Outher Mark Generation Generation Generation Sector	Commercial and Industrial (Double Li	ift Wideni	ng)								
Item Item Factor Oth Correction Outher Mark Generation Generation Generation Sector	_	Width -	Depth -	Conversion		Crossfall			Cost/km		
Granular A 5 150 2.2 1 1600 91000 8 17 Granular B 5 450 2.1 450 7700 5 220 H0 Mix 8 90 2.45 1 353 2117 5135:00 5 200 Minor 4 900 2.45 1 353 2117 5135:00 5 200 Minor Items @ 25%. 900 2.45 1 353 2117 5135:00 5 10 Gravel Road Widening 1 100 2.2 1 330 110:00 5 13 Gravel Road Widening 1 1400 2.2 1 330 110:00 5 3 Gravel Road Widening 1 1400 2.2 1 330 110:00 5 3 7 Gravel Road Widening 1 1400 2.2 1 900 51:00 5 3 7 Gravel Road Wi	Item				Unit		Quantity	Unit Cost			
Granular A 5 150 2.2 1 1600 91000 8 17 Granular B 5 450 2.1 450 7700 5 220 H0 Mix 8 90 2.45 1 353 2117 5135:00 5 200 Minor 4 900 2.45 1 353 2117 5135:00 5 200 Minor Items @ 25%. 900 2.45 1 353 2117 5135:00 5 10 Gravel Road Widening 1 100 2.2 1 330 110:00 5 13 Gravel Road Widening 1 1400 2.2 1 330 110:00 5 3 Gravel Road Widening 1 1400 2.2 1 330 110:00 5 3 7 Gravel Road Widening 1 1400 2.2 1 900 51:00 5 3 7 Gravel Road Wi	Earth Excavation	2	600		m3		1200	\$15.00	\$ 18		
Granutar B. 5 450 2 1 900 2.10 1000 1000 3.02 3.000 3.02 3.000 3.02 3.000 3.02 3.000 3.02 3.000 3.02 3.000 3.02 3.000 3.02 3.000 3.02 3.000 3.02 3.000 3.02 3.000 3.02 3.000 3.02 3.000 3.02 3.000 3.02 3.000 3.02 3.000				2.2							
Mailing 4 m2 4000 \$3.00 \$1.2 Minor Items @ 25% \$9.00 \$1.00 \$3.00 \$1.2 \$9.00 RW2 4555 (widening one side) Item Width Depth Conversion Unit Crossfall Countity Unit Cost Cost,Mar Granular A 1 1300 2.2 1 330 \$10.00 \$1.3 3 Granular A 1 1450 2 1 900 \$1.00 \$1.6 3	Granular B	5	450	2	t		4500		\$ 32		
Minor Items @ 25% s s of RW2 4355 (widening one side) Gravel Road Widening Barth Conversion Unit Crossfall Council In Conversion In In Conversion In	Hot Mix	8	90	2.45	t	353	2117	\$135.00	\$ 286		
Recard Widening NW2 455 (widening one side) Gravel Road Widening Item Mith Depth - 1 Conversion Itel Conversion Conversion Itel Conversion Itel Conversion Itel Conversion Conversion Itel Conversion Itel Conversion Conversion <td< td=""><td>Milling</td><td>4</td><td></td><td></td><td>m2</td><td></td><td>4000</td><td>\$3.00</td><td>\$ 12</td><td></td></td<>	Milling	4			m2		4000	\$3.00	\$ 12		
Gravel Road Widening Item Width - Depth - Imm Conversion Factor Unit Crossfall Conversion (with 1000) Conversion (with 10	Minor Items @ 25%										
Item With - Depth mm Conversion Factor Unit Cost Cost Mm (x 1000) Cost Mm (x 1000) Earth Excavation 2 600 m3 1200 \$15.00 \$3 Granular A 1 150 2.2 1 330 \$10.00 \$3 Granular B 1 150 2.2 1 330 \$10.00 \$3 Granular B 1								RW2	455	(widening one side)	
Item With - Depth mm Conversion Factor Unit Cost Cost Mm (x 1000) Cost Mm (x 1000) Earth Excavation 2 600 m3 1200 \$15.00 \$3 Granular A 1 150 2.2 1 330 \$10.00 \$3 Granular B 1 150 2.2 1 330 \$10.00 \$3 Granular B 1	Gravel Road Widening										
Inff m m Factor Ontil Correction Outinity		Width	Denth	Conversion		Crossfall			Cost/km	1	
Earth Excavation 2 400 m3 1200 \$1500 \$ 16 Granular A 1 150 2.2 1 330 \$10.00 \$ 36 Granular B 11 450 2.2 1 900 \$70.00 \$ 6 Minor Items @ 25% \$ 1 900 \$70.00 \$ 6 Rural: Full Excavation and Reconstruction - Graversion Item Graversion Item Unit Crossfall Correction Ouanity Unit Cost Cost/Km (x 1000) Granular B 3 150 2 1 990 \$10.00 \$ 10 Granular B 3 150 2 1 990 \$10.00 \$ 10 Granular B 5 450 2 1 990 \$10.00 \$ 10 Granular B 5 450 2 1 4500 \$ 10 Granular B 5 450 2 1 4500	Item		-		Unit		Quantity	Unit Cost			
Granular A 1 150 2.2 1 330 \$10.00 \$ 3 Granular B 1 450 2 1 900 \$7.00 \$ 6 Minor Items @ 25% 5 7 GW 3 6 7 Rurat: Full Excavation and Reconstruction - Graves (or momentation of the	Forth Execution			1 40101	m2	concouch	1200	¢1E 00			
Granular B 1 450 2 1 900 \$7.00 \$ 6 Minor Items @ 25%		2		2.2							
Minor Items @ 25% \$ 7 GW 35 (widening one side) Rarat: Full Excavation and Reconstruction - Gravel (6 m surface width) Image: Conversion on the surface width) Image: Conversion on the surface width) Conversion on the surface width Image: Conversion on the surface width Conversion on the surface width Image: Conversion on the surface width Image: Conversion on the surface width Conversion on the surface width Image: Conversion on the surface width Conversion function on the surface width Image: Conversion on the surface width <th con<="" td=""><td></td><td>1</td><td></td><td></td><td></td><td></td><td></td><td></td><td></td><td></td></th>	<td></td> <td>1</td> <td></td> <td></td> <td></td> <td></td> <td></td> <td></td> <td></td> <td></td>		1								
Rural: Full Excavation and Reconstruction - Gravel (6 m surface width) Conversion Factor Unit Conversion Conversion Factor Unit Constant Consection Quantity Unit Cost (x 1000) Conversion (x 1000) Earth Excavation 5 600 m3 3000 \$15.00 \$ 45 Granular A 3 150 2.2 1 990 \$ 1000 \$ 100 Granular B 5 450 2 1 4500 \$ 32 Minor Items @ 25% 5 2 1 4500 \$ 510.00 \$ 100 Rural: Full Excavation and Reconstruction - 1 Lift 5 6600 m3 30000 \$ 515.00 \$ 45 Rural: Full Excavation and Reconstruction - 1 Lift 10ppth - Conversion Unit Crossfall Correction Quantity Unit Cost Cost/km (x 1000) Asphait Removal - Full Depth 3 50 2.2 1 1320 \$ 100.00 \$ 135 Granular A 4 150 2.2 1 1320 \$ 100.00 \$ 135 Granular		· ·	430	2	t		700	Ψ7.00			
Item Width n Depth nm Conversion Factor Unit Crossfall Conversion Conversion Pactor Quantity Unit Cost Cost/km (x 1000) Earth Excavation 5 600 m3 3000 \$15.00 \$ 450 Granular A 3 150 2.2 1 990 \$10.00 \$ 10 Granular B 5 4.50 2.1 4.50 \$ 7.00 \$ 22 Granular B 5 4.50 2.1 4.50 \$ 7.00 \$ 22 Recond G 108 100 \$ 100 \$ 22 1 990 \$10.00 \$ 10 Granular B 5 4.50 2.1 1 450 \$ 7.00 \$ 22 Recond G 108 (per Lane Kilometre) \$ 22 \$ 100 \$ 100 \$ 100 Riral: Full Excavation and Reconstructor - 1 Lift Conversion frame Conversion fractor Quantity Unit Cost Cost/km (x 1000) Granular B 5 600 m3 3000 \$ 56.00 \$ 13 <		4						GW		(widening one side)	
Item Width n Depth nm Conversion Factor Unit Crossfall Conversion Conversion Pactor Quantity Unit Cost Cost/km (x 1000) Earth Excavation 5 600 m3 3000 \$15.00 \$ 450 Granular A 3 150 2.2 1 990 \$10.00 \$ 10 Granular B 5 4.50 2.1 4.50 \$ 7.00 \$ 22 Granular B 5 4.50 2.1 4.50 \$ 7.00 \$ 22 Recond G 108 100 \$ 100 \$ 22 1 990 \$10.00 \$ 10 Granular B 5 4.50 2.1 1 450 \$ 7.00 \$ 22 Recond G 108 (per Lane Kilometre) \$ 22 \$ 100 \$ 100 \$ 100 Riral: Full Excavation and Reconstructor - 1 Lift Conversion frame Conversion fractor Quantity Unit Cost Cost/km (x 1000) Granular B 5 600 m3 3000 \$ 56.00 \$ 13 <											
Item m m Factor Unit Correction Oblinity Unit Cost (x 1000) Earth Excavation 5 600 m3 3000 \$15.00 \$ 45 Granular A 3 150 2.2 1 990 \$10.00 \$ 10 Granular B 3 150 2.2 1 990 \$10.00 \$ 10 Granular B 450 2 1 4500 \$ 7.00 \$ 32 Minor Items @ 25% 1	Rural: Full Excavation and Reconstrue	ction - Gr	avel (6 m	n surface wid	lth)	1	1		1		
m mm Factor Correction Mode (k 1000) Earth Excavation 5 600 m3 3000 \$15.00 \$45 Granular A 3 150 2.2 1 990 \$10.00 \$100 Granular A 5 450 2.1 4500 \$7.00 \$100 Granular B 5 450 2.1 4500 \$7.00 \$100 Minor Items@25% Image: Second G 108 (per Lane Kilometre) Rural: Full Excavation and Reconstructor - 1 Lift Image: Second G 108 (per Lane Kilometre) Record Full Depth 3 Conversion Mint Crossfall Quantity Unit Cost Cost/km Granular B 5 600 m3 3000 \$15.00 \$18 Granular B 5 600 m3 3000 \$15.00 \$18 Granular B 5 450 2.2 1 31300 \$15.00 \$32 Granular B 5 4	ltem	Width -	Depth -	Conversion	Unit		Quantity	Unit Cost	Cost/km		
Granular A 3 150 2.2 t 990 \$10.00 \$ 10 Granular B 5 450 2 t 4500 \$7.00 \$ 32 Minor Items @ 25% \$ 2 t 4500 \$7.00 \$ 32 Rural: Full Excavation and Reconstruction - 1 Lift Conversion rmm Unit Crossfall Correction Quantity Unit Cost Cost/Km (x 1000) Rural: Full Excavation 5 600 m3 3000 \$6.00 \$ 18 Granular A 4 150 2.2 t 1320 \$10.00 \$ 322 Recon R 5 650 2.45 t 1320 \$10.00 \$ 132 Granular A 4 150 2.45 t 3688 \$135.00 \$ 32 Hot Mix 3 50 2.45 t 368 \$135.00 \$ 33 32 Semi-Urban: Full Excavation and Reconstruction - 1 Lift Item Midth - Depth - mm Conversion Factor Unit Cost/Km (x 1000	nem	m	mm	Factor	onn	Correction	Quantity	enn cest	(x 1000)		
Granular A 3 150 2.2 t 990 \$10.00 \$ 10 Granular B 5 450 2 t 4500 \$7.00 \$ 32 Minor Items @ 25% \$ 2 t 4500 \$7.00 \$ 32 Rural: Full Excavation and Reconstruction - 1 Lift Conversion rmm Unit Crossfall Correction Quantity Unit Cost Cost/Km (x 1000) Rural: Full Excavation 5 600 m3 3000 \$6.00 \$ 18 Granular A 4 150 2.2 t 1320 \$10.00 \$ 322 Recon R 5 650 2.45 t 1320 \$10.00 \$ 132 Granular A 4 150 2.45 t 3688 \$135.00 \$ 32 Hot Mix 3 50 2.45 t 368 \$135.00 \$ 33 32 Semi-Urban: Full Excavation and Reconstruction - 1 Lift Item Midth - Depth - mm Conversion Factor Unit Cost/Km (x 1000											
Granular A 3 150 2.2 t 990 \$10.00 \$ 10 Granular B 5 450 2 t 4500 \$7.00 \$ 32 Minor Items @ 25% \$ 2 t 4500 \$7.00 \$ 32 Rural: Full Excavation and Reconstruction - 1 Lift Conversion rmm Unit Crossfall Correction Quantity Unit Cost Cost/Km (x 1000) Rural: Full Excavation 5 600 m3 3000 \$6.00 \$ 18 Granular A 4 150 2.2 t 1320 \$10.00 \$ 322 Recon R 5 650 2.45 t 1320 \$10.00 \$ 132 Granular A 4 150 2.45 t 3688 \$135.00 \$ 32 Hot Mix 3 50 2.45 t 368 \$135.00 \$ 33 32 Semi-Urban: Full Excavation and Reconstruction - 1 Lift Item Midth - Depth - mm Conversion Factor Unit Cost/Km (x 1000				I					1		
Granular B 5 450 2 t 450 \$7.00 \$32 Minor Items @ 25% Image: State of the state o											
Minor Items @ 25% S 22 Recon G 108 (per Lane Kilometre) Rural: Full Excavation and Reconstruction - 1 Lift Item Width - 0 Peth - Ractor Conversion Recore Conversion Quantity Unit Cossfall Correction Quantity Unit Cost Cost/Kmg (cost/kmg (c											
Rural: Full Excavation and Reconstruction - 1 Lift Earch Conversion Unit Crossfall Correction Quantity Unit Cost Cost/ (x 1000) Asphalt Removal - Full Depth 3 m2 3000 \$6.00 \$18 Earth Excavation 5 600 m3 3000 \$15.00 \$45 Granular A 4 150 2.2 t 1320 \$10.00 \$32 Hot Mix 3 50 2.45 t 368 \$135.00 \$50 Minor Items @ 25% - 72 1 368 \$135.00 \$50 Semi-Urban: Full Excavation and Reconstruction - 1 Lift Item Width - Min Depth - mm Conversion Factor Unit Crossfall Correction Quantity Unit Cost Cost/km (x 1000) Semi-Urban: Full Excavation and Reconstruction - 1 Lift Item Width - Min Depth - Mino Conversion Factor Unit Crossfall Correction Quantity Unit Cost Cost/km (x 1000) Stant Excavation	Granular A	3	150		t		990	\$10.00	\$ 10		
Rural: Full Excavation and Reconstruction - 1 Lift Earch Conversion Unit Crossfall Correction Quantity Unit Cost Cost/ (x 1000) Asphalt Removal - Full Depth 3 m2 3000 \$6.00 \$18 Earth Excavation 5 600 m3 3000 \$15.00 \$45 Granular A 4 150 2.2 t 1320 \$10.00 \$32 Hot Mix 3 50 2.45 t 368 \$135.00 \$50 Minor Items @ 25% - 72 1 368 \$135.00 \$50 Semi-Urban: Full Excavation and Reconstruction - 1 Lift Item Width - Min Depth - mm Conversion Factor Unit Crossfall Correction Quantity Unit Cost Cost/km (x 1000) Semi-Urban: Full Excavation and Reconstruction - 1 Lift Item Width - Min Depth - Mino Conversion Factor Unit Crossfall Correction Quantity Unit Cost Cost/km (x 1000) Stant Excavation	Granular A	3	150		t		990	\$10.00	\$ 10		
Rural: Full Excavation and Reconstruction - 1 Lift Item Width - m Depth - fractor Conversion Fractor Unit Crossfall Correction Quantity Unit Cost Cost/km (x 1000) Asphalt Removal - Full Depth 3 m2 3000 \$6.00 \$18 Earth Excavation 5 600 m3 3000 \$15.00 \$45 Granular A 4 150 2.2 t 1320 \$10.00 \$32 Hot Mix 3 50 2.45 t 368 \$135.00 \$50 Minor Items @ 25% \$39 \$39 \$39 \$39 \$39 \$39 Semi-Urban: Full Excavation and Reconstruction - 1 Lift \$300 \$6.00 \$18 \$39 Semi-Urban: Full Excavation and Reconstruction - 1 Lift \$300 \$6.00 \$18 \$300 Asphalt Removal - Full Depth \$3 m2 3000 \$6.00 \$18 Earth Excavation \$600 m3 3000 \$15.00 \$45 Granular A \$4 150	Granular A Granular B	3	150		t		990	\$10.00	\$ 10 \$ 32		
Item Width - m Depth - m Conversion Factor Unit Crossfall Correction Quantity Unit Cost Cost/km (x 1000) Asphalt Removal - Full Depth 3 m2 3000 \$6.00 \$18 Earth Excavation 5 600 m3 3000 \$15.00 \$45 Granular A 4 150 2.2 t 1320 \$10.00 \$13 Granular B 5 450 2 t 4500 \$7.00 \$32 Mot Mix 3 50 2.45 t 368 \$350 \$50 Minor Items @ 25% s 39 Recon 1R 197 (per Lane Kilometre) Semi-Urban: Full Excavation and Reconstruction - 1 Lift Item Width - m Depth - mm Conversion Factor Unit Crossfall Correction Quantity Unit Cost Cost/km (x 1000) Semi-Urban: Full Excavation and Reconstruction - 1 Lift Item mm Conversion Factor Unit Crossfall Correction Quantity Unit Cost	Granular A Granular B	3	150		t		990	\$10.00 \$7.00	\$ 10 \$ 32 \$ 22	(per Lane Kilometre)	
Item m mm Factor Unit Correction Utanity Unit Cost (x 1000) Asphalt Removal - Full Depth 3 m2 3000 \$6.00 \$18 Earth Excavation 5 600 m3 3000 \$10.00 \$12 Granular A 4 150 2.2 t 1320 \$10.00 \$32 Granular B 5 450 2.2 t 368 \$135.00 \$32 Hot Mix 3 50 2.45 t 368 \$135.00 \$50 Minor Items @ 25% 368 \$135.00 \$50 \$50 Semi-Urban: Full Excavation and Recorrectror - 1 Lift Item Midth - Depth - Conversion Quantity Unit Cost Cost/km Asphalt Removal - Full Depth 3 m2 3000 \$6.00 \$18 Earth Excavation 5 600 m3 3000 \$15.00 \$18 Granular A	Granular A Granular B Minor Items @ 25%	3 5	150 450		t		990	\$10.00 \$7.00	\$ 10 \$ 32 \$ 22	(per Lane Kilometre)	
m mm Factor Correction P (X 1000) K K Solution Solution </td <td>Granular A Granular B Minor Items @ 25%</td> <td>3 5</td> <td>150 450</td> <td></td> <td>t</td> <td></td> <td>990</td> <td>\$10.00 \$7.00</td> <td>\$ 10 \$ 32 \$ 22</td> <td>(per Lane Kilometre)</td>	Granular A Granular B Minor Items @ 25%	3 5	150 450		t		990	\$10.00 \$7.00	\$ 10 \$ 32 \$ 22	(per Lane Kilometre)	
Earth Excavation 5 600 m3 3000 \$15.00 \$45 Granular A 4 150 2.2 t 1320 \$10.00 \$13 Granular B 5 450 2 t 4500 \$7.00 \$32 Hot Mix 3 50 2.45 t 368 \$135.00 \$50 Minor Items @ 25% ************************************	Granular A Granular B Minor Items @ 25% Rural: Full Excavation and Reconstruct	3 5	150 450 	2 Conversion	t		990 4500	\$10.00 \$7.00 Recon G	\$ 10 \$ 32 \$ 22 108 Cost/km	(per Lane Kilometre)	
Earth Excavation 5 600 m3 3000 \$15.00 \$45 Granular A 4 150 2.2 t 1320 \$10.00 \$13 Granular B 5 450 2 t 4500 \$7.00 \$32 Hot Mix 3 50 2.45 t 368 \$135.00 \$50 Minor Items @ 25% ************************************	Granular A Granular B Minor Items @ 25% Rural: Full Excavation and Reconstruct	3 5 ction - 1 L Width -	150 450 	2 Conversion	t		990 4500	\$10.00 \$7.00 Recon G	\$ 10 \$ 32 \$ 22 108 Cost/km	(per Lane Kilometre)	
Granular A 4 150 2.2 t 1320 \$10.00 \$13 Granular B 5 450 2 t 4500 \$7.00 \$32 Hot Mix 3 50 2.45 t 368 \$135.00 \$50 Minor Items @ 25% \$309 \$8 \$135.00 \$50 \$39 Semi-Urban: Full Excavation and Reconstruction 1 Lift Conversion mm Unit Crossfall Correction Quantity Unit Cost Cost/km (x 1000) Semi-Urban: Full Excavation and Reconstruction 1 Bepth - Imm Conversion mm Unit Crossfall Correction Quantity Unit Cost Cost/km (x 1000) Kernoval - Full Depth 3 m m2 3000 \$6.00 \$13 Granular A 4 150 2.2 t 1320 \$10.00 \$13 Granular B 5 450 2 t 1320 \$10.00 \$13 Granular B 5 450 2 t 368 \$135.00 \$50 Hot Mix 3 50 2.45 t <t< td=""><td>Granular A Granular B Minor Items @ 25% Rural: Full Excavation and Reconstruc Item</td><td>stion - 1 l Width - m</td><td>150 450 ift Depth - mm</td><td>2 Conversion</td><td>t t Unit</td><td></td><td>990 4500 <i>Quantity</i></td><td>\$10.00 \$7.00 Recon G</td><td>\$ 10 \$ 32 \$ 22 108 Cost/km (x 1000)</td><td>(per Lane Kilometre)</td></t<>	Granular A Granular B Minor Items @ 25% Rural: Full Excavation and Reconstruc Item	stion - 1 l Width - m	150 450 ift Depth - mm	2 Conversion	t t Unit		990 4500 <i>Quantity</i>	\$10.00 \$7.00 Recon G	\$ 10 \$ 32 \$ 22 108 Cost/km (x 1000)	(per Lane Kilometre)	
Granular B 5 450 2 t 4500 \$7.00 \$ 32 Hot Mix 3 50 2.45 t 368 \$135.00 \$ 50 Minor Items @ 25% \$ 39 Recon 1R 197 (per Lane Kilometre) Semi-Urban: Full Excavation and Reconstruction - 1 Lift Item Width - m Depth - m Conversion Factor Unit Crossfall Correction Quantity Unit Cost Cost/km (x 1000) Asphalt Removal - Full Depth 3 m2 3000 \$6.00 \$ 18 Earth Excavation 5 600 m3 3000 \$15.00 \$ 455 Granular A 4 150 2.2 t 1320 \$10.00 \$ 13 Granular B 5 450 2 t 368 \$135.00 \$ 32 Hot Mix 3 50 2.45 t 368 \$135.00 \$ 50 Minor Items @ 25% 5 450 2 t 368 \$135.00 \$ 50	Granular A Granular B Minor Items @ 25% Rural: Full Excavation and Reconstruc <i>Item</i> Asphalt Removal - Full Depth	stion - 1 L Width - m	150 450 ift Depth - mm	2 Conversion	t t Unit		990 4500 <i>Quantity</i> 3000	\$10.00 \$7.00 Recon G Unit Cost \$6.00	\$ 10 \$ 32 \$ 22 108 Cost/km (x 1000) \$ 18	(per Lane Kilometre)	
Hot Mix 3 50 2.45 t 368 \$135.00 \$50 Minor Items @ 25% \$39 Recon 1R 197 (per Lane Kilometre) Semi-Urban: Full Excavation and Reconstruction - 1 Lift Conversion mm Unit Crossfall Correction Quantity Unit Cost Cost/km (x 1000) Item Width - m Depth - m Conversion Factor Unit Crossfall Correction Quantity Unit Cost Cost/km (x 1000) Earth Excavation 5 600 m3 3000 \$6.00 \$ 18 Earth Excavation 5 600 m3 3000 \$15.00 \$ 455 Granular A 4 150 2.2 t 1320 \$10.00 \$ 13 Granular B 5 450 2 t 368 \$135.00 \$ 30 Hot Mix 3 50 2.45 t 368 \$135.00 \$ 50 Minor Items @ 25% 55% 50 50 \$ 30 \$ 30 \$ 300 \$ 50	Granular A Granular B Minor Items @ 25% Rural: Full Excavation and Reconstruc <i>Item</i> Asphalt Removal - Full Depth Earth Excavation	3 5 5 5 5 7 7 7 7 7 7 7 7 7 7 7 7 7 7 7	150 450 ift Depth - mm 600	2 Conversion Factor	t t Unit m2 m3		990 4500 <i>Quantity</i> 3000 3000	\$10.00 \$7.00 Recon G Unit Cost \$6.00 \$15.00	\$ 10 \$ 32 \$ 22 108 Cost/km (x 1000) \$ 18 \$ 45	(per Lane Kilometre)	
Minor Items @ 25%\$ 39 Recon 1R\$ 39 197(per Lane Kilometre)Semi-Urban: Full Excavation and Reconstruction - 1 Lift ItemWidth - mDepth - mmConversion FactorUnitCrossfall CorrectionQuantityUnit CostCost/km (x 1000)Asphalt Removal - Full Depth3m23000\$6.00\$ 18 5Earth Excavation5600m33000\$15.00\$ 45 5Granular A41502.211320\$10.00\$ 13 5Granular B54502450\$7.00\$ 32 5\$ 39Minor Items @ 25%555\$ 39\$ 300\$ 135.00\$ 50 5	Granular A Granular B Minor Items @ 25% Rural: Full Excavation and Reconstruc <i>Item</i> Asphalt Removal - Full Depth Earth Excavation Granular A	3 5 ction - 1 l Width - m 3 5 4	150 450 ift Depth - mm 600 150	2 Conversion Factor 2.2	t t Unit m2 m3 t		990 4500 <i>Quantity</i> 3000 3000 1320	\$10.00 \$7.00 Recon G Unit Cost \$6.00 \$15.00 \$10.00	\$ 10 \$ 32 \$ 22 108 Cost/km (x 1000) \$ 18 \$ 45 \$ 13	(per Lane Kilometre)	
Recon 1R197(per Lane Kilometre)Semi-Urban: Full Excavation and RecurstructionJuitConversion FactorUnitCrossfall CorrectionQuantityUnit CostCost/km (x 1000)ItemWidth - mDepth - mConversion FactorUnitCrossfall CorrectionQuantityUnit CostCost/km (x 1000)Asphalt Removal - Full Depth30m23000\$6.00\$ 18Earth Excavation5600m33000\$15.00\$ 45Granular A41502.2t1320\$10.00\$ 13Granular B54502t4500\$ 7.00\$ 32Hot Mix3502.45t368\$135.00\$ 50Minor Items @ 25%55555555	Granular A Granular B Minor Items @ 25% Rural: Full Excavation and Reconstrue <i>Item</i> Asphalt Removal - Full Depth Earth Excavation Granular A Granular B	3 5 ction - 1 L Width - m 3 5 4 5	150 450 ift Depth - mm 600 150 450	2 Conversion Factor	t t <i>Unit</i> m2 m3 t t		990 4500 <i>Quantity</i> 3000 3000 1320 4500	\$10.00 \$7.00 Recon G Unit Cost \$6.00 \$15.00 \$10.00 \$7.00	\$ 10 \$ 32 \$ 22 108 Cost/km (x 1000) \$ 18 \$ 45 \$ 13 \$ 32	(per Lane Kilometre)	
Semi-Urban: Full Excavation and Reconstruction - 1 LiftItemWidth - mDepth - mmConversion FactorUnitCrossfall CorrectionQuantityUnit CostCost/km (x 1000)Asphalt Removal - Full Depth3m23000\$6.00\$ 18Earth Excavation5600m33000\$15.00\$ 45Granular A41502.2t1320\$10.00\$ 13Granular B54502t4500\$7.00\$ 32Hot Mix3502.45t368\$135.00\$ 50Minor Items @ 25%55\$ 39\$ 39\$ 39	Granular A Granular B Minor Items @ 25% Rural: Full Excavation and Reconstruc <i>Item</i> Asphalt Removal - Full Depth Earth Excavation Granular A Granular B Hot Mix	3 5 ction - 1 L Width - m 3 5 4 5	150 450 ift Depth - mm 600 150 450	2 Conversion Factor	t t <i>Unit</i> m2 m3 t t		990 4500 <i>Quantity</i> 3000 3000 1320 4500	\$10.00 \$7.00 Recon G Unit Cost \$6.00 \$15.00 \$10.00 \$7.00	\$ 10 \$ 32 \$ 22 108 Cost/km (x 1000) \$ 18 \$ 45 \$ 13 \$ 32 \$ 50	(per Lane Kilometre)	
ItemWidth - mDepth - mmConversion FactorUnitCrossfall CorrectionOuantityUnit CostCost/km (x 1000)Asphalt Removal - Full Depth3m23000\$6.00\$18Earth Excavation5600m33000\$15.00\$45Granular A41502.2t1320\$10.00\$13Granular B54502t4500\$7.00\$32Hot Mix3502.45t368\$135.00\$50Minor Items @ 25%539\$39\$300	Granular A Granular B Minor Items @ 25% Rural: Full Excavation and Reconstruc <i>Item</i> Asphalt Removal - Full Depth Earth Excavation Granular A Granular B Hot Mix	3 5 ction - 1 L Width - m 3 5 4 5	150 450 ift Depth - mm 600 150 450	2 Conversion Factor	t t <i>Unit</i> m2 m3 t t		990 4500 <i>Quantity</i> 3000 3000 1320 4500	\$10.00 \$7.00 Recon G <i>Unit Cost</i> \$6.00 \$15.00 \$10.00 \$7.00 \$135.00	\$ 10 \$ 32 \$ 22 108 Cost/km (x 1000) \$ 18 \$ 45 \$ 13 \$ 32 \$ 50 \$ 39		
Inem m Factor Unit Correction Unit Cost (x 100) Asphalt Removal - Full Depth 3 m2 3000 \$6.00 \$18 Earth Excavation 5 600 m3 3000 \$15.00 \$45 Granular A 4 150 2.2 t 1320 \$10.00 \$13 Granular B 5 450 2 t 4500 \$7.00 \$32 Hot Mix 3 50 2.45 t 368 \$135.00 \$50	Granular A Granular B Minor Items @ 25% Rural: Full Excavation and Reconstruc Item Asphalt Removal - Full Depth Earth Excavation Granular A Granular B Hot Mix Minor Items @ 25%	3 5 ction - 1 L Width - m 3 5 4 5 4 5	150 450 ift Depth - mm 600 150 450 50	2 Conversion Factor 2.2 2.45	t t <i>Unit</i> m2 m3 t t		990 4500 <i>Quantity</i> 3000 3000 1320 4500	\$10.00 \$7.00 Recon G <i>Unit Cost</i> \$6.00 \$15.00 \$10.00 \$7.00 \$135.00	\$ 10 \$ 32 \$ 22 108 Cost/km (x 1000) \$ 18 \$ 45 \$ 13 \$ 32 \$ 50 \$ 39		
m mm Factor Correction P (x 1000) Asphalt Removal - Full Depth 3 m2 3000 \$6.00 \$18 Earth Excavation 5 600 m3 3000 \$15.00 \$45 Granular A 4 150 2.2 t 1320 \$10.00 \$13 Granular B 5 450 2 t 4500 \$7.00 \$32 Hot Mix 3 50 2.45 t 368 \$135.00 \$50 Minor Items @ 25% 5 39 \$39 \$39	Granular A Granular B Minor Items @ 25% Rural: Full Excavation and Reconstruc Item Asphalt Removal - Full Depth Earth Excavation Granular A Granular B Hot Mix Minor Items @ 25%	3 5 ction - 1 L Width - m 3 5 4 5 4 5	150 450 ift Depth - mm 600 150 450 50	2 Conversion Factor 2.2 2.45	t t <i>Unit</i> m2 m3 t t		990 4500 <i>Quantity</i> 3000 3000 1320 4500	\$10.00 \$7.00 Recon G <i>Unit Cost</i> \$6.00 \$15.00 \$10.00 \$7.00 \$135.00	\$ 10 \$ 32 \$ 22 108 Cost/km (x 1000) \$ 18 \$ 45 \$ 13 \$ 32 \$ 50 \$ 39		
Earth Excavation 5 600 m3 3000 \$15.00 \$45 Granular A 4 150 2.2 t 1320 \$10.00 \$13 Granular A 5 450 2 t 4500 \$7.00 \$32 Hot Mix 3 50 2.45 t 368 \$135.00 \$50 Minor Items @ 25% \$39 \$39 \$300 \$100 \$100	Granular A Granular B Minor Items @ 25% Rural: Full Excavation and Reconstruc <i>Item</i> Asphalt Removal - Full Depth Earth Excavation Granular A Granular A Granular B Hot Mix Minor Items @ 25% Semi-Urban: Full Excavation and Rec	3 5 ction - 1 I Width - m 3 5 4 4 5 3 3	150 450 <i>Depth - mm</i> 600 150 450 50	2 Conversion Factor 2.2 2.45	t t Unit m2 m3 t t t t	Correction	990 4500 <i>Quantity</i> 3000 3000 1320 4500 368	\$10.00 \$7.00 Recon G <i>Unit Cost</i> \$6.00 \$15.00 \$10.00 \$7.00 \$135.00 Recon 1R	\$ 10 \$ 32 \$ 22 108 Cost/km (x 1000) \$ 18 \$ 45 \$ 13 \$ 45 \$ 13 \$ 32 \$ 50 \$ 39 197		
Earth Excavation 5 600 m3 3000 \$15.00 \$45 Granular A 4 150 2.2 t 1320 \$10.00 \$13 Granular A 5 450 2 t 4500 \$7.00 \$32 Hot Mix 3 50 2.45 t 368 \$135.00 \$50 Minor Items @ 25% 50 50 \$39 \$39 \$39 \$300	Granular A Granular B Minor Items @ 25% Rural: Full Excavation and Reconstruc <i>Item</i> Asphalt Removal - Full Depth Earth Excavation Granular A Granular A Granular B Hot Mix Minor Items @ 25% Semi-Urban: Full Excavation and Rec	3 5 5 5 5 5 5 7 7 7 7 7 7 7 7 7 7 7 7 7	150 450 ift Depth - mm 600 150 450 50 0n - 1 Lift Depth -	2 Conversion Factor 2.2 2.45 Conversion	t t Unit m2 m3 t t t t	Correction	990 4500 <i>Quantity</i> 3000 3000 1320 4500 368	\$10.00 \$7.00 Recon G <i>Unit Cost</i> \$6.00 \$15.00 \$10.00 \$7.00 \$135.00 Recon 1R	\$ 10 \$ 32 \$ 22 108 Cost/km (x 1000) \$ 18 \$ 45 \$ 13 \$ 32 \$ 50 \$ 39 197 Cost/km		
Granular A 4 150 2.2 t 1320 \$10.00 \$13 Granular B 5 450 2 t 4500 \$7.00 \$32 Hot Mix 3 50 2.45 t 368 \$135.00 \$50 Minor Items @ 25% 5% 5% 5% 5% \$39	Granular A Granular B Minor Items @ 25% Rural: Full Excavation and Reconstruc <i>Item</i> Asphalt Removal - Full Depth Earth Excavation Granular A Granular A Granular B Hot Mix Minor Items @ 25% Semi-Urban: Full Excavation and Rec	ction - 1 L Width - m 3 5 4 5 3 3 5 5 4 4 5 3 3	150 450 ift Depth - mm 600 150 450 50 0n - 1 Lift Depth -	2 Conversion Factor 2.2 2.45 Conversion	t t Unit m2 m3 t t t t	Correction	990 4500 <i>Quantity</i> 3000 3000 1320 4500 368	\$10.00 \$7.00 Recon G <i>Unit Cost</i> \$6.00 \$15.00 \$10.00 \$7.00 \$135.00 Recon 1R	\$ 10 \$ 32 \$ 22 108 Cost/km (x 1000) \$ 18 \$ 45 \$ 13 \$ 32 \$ 50 \$ 39 197 Cost/km		
Granular B 5 450 2 t 4500 \$7.00 \$32 Hot Mix 3 50 2.45 t 368 \$135.00 \$50 Minor Items@25% \$39	Granular A Granular B Minor Items @ 25% Rural: Full Excavation and Reconstrue Item Asphalt Removal - Full Depth Earth Excavation Granular A Granular A Granular B Hot Mix Minor Items @ 25% Semi-Urban: Full Excavation and Reco Item	ction - 1 L Width - m 3 5 4 5 3 3 5 5 4 4 5 5 3 3	150 450 <i>Depth - mm</i> 600 150 450 50 on - 1 Lift <i>Depth - mm</i>	2 Conversion Factor 2.2 2.45 Conversion	t t Unit m2 m3 t t t t Unit	Correction	990 4500 <i>Quantity</i> 3000 3000 1320 4500 368 <i>Quantity</i>	\$10.00 \$7.00 Recon G <i>Unit Cost</i> \$6.00 \$15.00 \$10.00 \$7.00 \$135.00 Recon 1R <i>Unit Cost</i>	\$ 10 \$ 32 \$ 22 108 Cost/km (x 1000) \$ 18 \$ 45 \$ 13 \$ 32 \$ 50 \$ 39 197 Cost/km (x 1000)		
Hot Mix 3 50 2.45 t 368 \$135.00 \$50 Minor Items @ 25% \$39	Granular A Granular B Minor Items @ 25% Rural: Full Excavation and Reconstrue Item Asphalt Removal - Full Depth Earth Excavation Granular A Granular A Granular B Hot Mix Minor Items @ 25% Semi-Urban: Full Excavation and Rec Item	3 5 ction - 1 L Width - 3 5 4 5 4 5 4 5 4 5 4 5 4 5 4 5 4 5 4 5 4 5 3 5 4 5 3 5 4 5 3 5	150 450 ift Depth - mm 600 150 450 50 0 - 1 Lift Depth - mm	2 Conversion Factor 2.2 2.45 Conversion	t t Unit m2 m3 t t t t Unit	Correction	990 4500 <i>Quantity</i> 3000 3000 1320 4500 368 <i>Quantity</i> 3000	\$10.00 \$7.00 Recon G <i>Unit Cost</i> \$6.00 \$15.00 \$135.00 Recon 1R <i>Unit Cost</i> <i>Unit Cost</i> \$6.00 \$135.00	\$ 10 \$ 32 \$ 22 108 Cost/km (x 1000) S 18 S 45 S 13 S 32 S 50 S 39 197 Cost/km (x 1000) S 18 S 45 S 13 S 32 S 50 S 39 197 Cost/km (x 1000) S 18 S 13 S 32 S 50 S 39 197 1 8 1 9 1 8 1 8 		
Minor Items @ 25% \$ 39	Granular A Granular B Minor Items @ 25% Rural: Full Excavation and Reconstruct Item Asphalt Removal - Full Depth Earth Excavation Granular A Granular B Hot Mix Minor Items @ 25% Semi-Urban: Full Excavation and Rec Item Asphalt Removal - Full Depth Earth Excavation Granular A	3 5 2 3 5 4 5 4 5 4 5 4 5 4 5 4 5 4 5 3 5 4 5 3 5 4 5 3 5 4	150 450 ift Depth - mm 600 150 450 50 0n - 1 Lift Depth - mm	2 Conversion Factor 2.2 2.45 Conversion Factor 2.2	t t Unit m2 m3 t t t t Unit Unit	Correction	990 4500 200 3000 3000 1320 4500 368 000 368 200 3000 3000 3000 1320	\$10.00 \$7.00 \$7.00 Recon G <i>Unit Cost</i> \$6.00 \$15.00 \$135.00 Recon 1R <i>Unit Cost</i> <i>Unit Cost</i> \$6.00 \$135.00 \$135.00 \$135.00 \$15.00 \$15.00 \$10.00	\$ 10 \$ 32 108 Cost/km (x 1000) S 18 S 45 S 13 S 32 S 50 S 39 197 Cost/km (x 1000) S 18 S 45 S 18 S 45 S 39 197		
	Granular A Granular B Minor Items @ 25% Rural: Full Excavation and Reconstruct Item Asphalt Removal - Full Depth Earth Excavation Granular A Granular B Hot Mix Minor Items @ 25% Semi-Urban: Full Excavation and Reco Item Asphalt Removal - Full Depth Earth Excavation Granular A Granular B	3 5 ction - 1 l Width - Midth - 7 3 5 4 5 3 5 4 5 3 5 4 5 3 5 4 5 3 5 4 5 3 5 4 5 3 5 4 5	150 450 ift Depth - mm 600 150 450 50 0 - 1 Lift Depth - mm 600 150 450	2 Conversion Factor 2.2 2.45 Conversion Factor 2.2 2.45	t t Unit m2 m3 t t t Unit Unit	Correction	990 4500 200 3000 3000 1320 4500 368 200 368 200 3000 3000 1320 4500	\$10.00 \$7.00 \$7.00 Recon G <i>Unit Cost</i> \$6.00 \$15.00 \$135.00 \$135.00 Recon 1R <i>Unit Cost</i> \$6.00 \$135.00 \$135.00 \$135.00 \$10.00 \$15.00 \$10.00 \$15.00 \$10.	\$ 10 \$ 32 \$ 22 108 Cost/km (x 1000) \$ 18 \$ 45 \$ 13 \$ 32 \$ 50 \$ 39 197 Cost/km (x 1000) \$ 18 \$ 45 \$ 18 \$ 45 \$ 32 \$ 50 \$ 39 197		
Recon 1S 197 (per Lane Kilometre)	Granular A Granular B Minor Items @ 25% Rural: Full Excavation and Reconstruct Item Asphalt Removal - Full Depth Earth Excavation Granular A Granular B Hot Mix Minor Items @ 25% Semi-Urban: Full Excavation and Reco Item Asphalt Removal - Full Depth Earth Excavation Granular A Granular A Granular B Hot Mix	3 5 ction - 1 l Width - Midth - 7 3 5 4 5 3 5 4 5 3 5 4 5 3 5 4 5 3 5 4 5 3 5 4 5 3 5 4 5	150 450 ift Depth - mm 600 150 450 50 0 - 1 Lift Depth - mm 600 150 450	2 Conversion Factor 2.2 2.45 Conversion Factor 2.2 2.45	t t Unit m2 m3 t t t Unit Unit	Correction	990 4500 200 3000 3000 1320 4500 368 200 368 200 3000 3000 1320 4500	\$10.00 \$7.00 \$7.00 Recon G <i>Unit Cost</i> \$6.00 \$15.00 \$135.00 \$135.00 Recon 1R <i>Unit Cost</i> \$6.00 \$135.00 \$135.00 \$135.00 \$10.00 \$15.00 \$10.00 \$15.00 \$10.	\$ 10 \$ 32 \$ 22 108 Cost/km (x 1000) \$ 18 \$ 45 \$ 13 \$ 32 \$ 50 \$ 39 197 Cost/km (x 1000) \$ 18 \$ 45 \$ 13 \$ 32 \$ 50 \$ 39 197		

	Junsulacu	on - 2 Lift							
	Width -	Depth -	Conversion		Crossfall	0	11-11-0 - 1	Cost/km	
Item	m	mm	Factor	Unit	Correction	Quantity	Unit Cost	(x 1000)	
Asphalt Removal - Full Depth	3			m2		3000	\$6.00	\$ 18	
Earth Excavation	5			m3		3000	\$15.00	\$ 45	
Granular A	4	150	2.2	t		1320	\$10.00	\$ 13	
Granular B	5	450	2	t		4500	\$7.00	\$ 32	
Hot Mix	3	90	2.45	t		662	\$135.00	\$ 89	
Minor Items @ 25%							Recon 2S	\$ 49 246	(per Lane Kilometre)
							100001120	2.0	
Urban: Full Excavation and Reconstru									
ltem	Width - m	Depth - mm	Conversion Factor	Unit	Crossfall Correction	Quantity	Unit Cost	Cost/km (x 1000)	
Asphalt Removal - Full Depth	4.25			m2		4250	\$6.00	\$ 26	
Earth Excavation	5.5	750		m3		4125	\$15.00	\$ 62	
Granular A	4.5	150	2.2	t		1485	\$10.00	\$ 15	
Granular B	5.5	600	2	t		6600	\$7.00	\$ 46	
Hot Mix	4.25	90	2.45	t		937	\$135.00	\$ 127	
Remove Curb and Gutter				m		1000	\$20.00	\$ 20.00	
Curb and Gutter				m		1000	\$133.50	\$ 133.50	
Minor Items @ 25%						1	Dayson	\$ 69	
L							Recon 2U	497	(per Lane Kilometre)
Rout and Seal				-		1		Cost!	
ltem				Unit		Quantity	Unit Cost	Cost/km (x 1000)	
Rout and Seal				m		1000	\$4.00	\$ 4	
						1	RS	4	(per Lane Kilometre)
							10	-	
Slurry Seal	Width -				1			Cost//	
Item	wiath - m			Unit		Quantity	Unit Cost	Cost/km (x 1000)	
Slurry Seal	7			m2		7000	\$2.90	\$ 20	
						1	SS	20	(per Lane Kilometre)
Microsurfacing									
Item	Width -					Quantity	Unit Cost	Cost/km	
nelli	~			Unit			0.000		
	m					-		(x 1000)	
Microsurfacing				Unit m2		7000	\$2.90	(x 1000) \$ 20	
						-		(x 1000)	(per Lane Kilometre)
	7					-	\$2.90	(x 1000) \$ 20	(per Lane Kilometre)
Microsurfacing	7 t	Depth - mm	Conversion Factor		Crossfall Correction	7000	\$2.90	(x 1000) \$ 20	(per Lane Kilometre)
Microsurfacing Semi-Urban: Upgrade to Urban - 2 Lift	T Width -			m2		7000	\$2.90 MS	(x 1000) \$ 20 20 Cost/km	(per Lane Kilometre)
Microsurfacing Semi-Urban: Upgrade to Urban - 2 Lift	Width - m	mm		m2 Unit		7000 Quantity	\$2.90 MS Unit Cost	(x 1000) \$ 20 20 Cost/km (x 1000)	(per Lane Kilometre)
Microsurfacing Semi-Urban: Upgrade to Urban - 2 Lift <i>Item</i> Asphalt Removal - Full Depth	7 Width - m 4.25	mm		m2 Unit m2		7000 <i>Quantity</i> 4250	\$2.90 MS Unit Cost \$6.00	(x 1000) \$ 20 20 Cost/km (x 1000) \$ 26	(per Lane Kilometre)
Microsurfacing Semi-Urban: Upgrade to Urban - 2 Lift <i>Item</i> Asphalt Removal - Full Depth Earth Excavation	7 Width - m 4.25 5.5	600	Factor	m2 <i>Unit</i> m2 m3		7000 Quantity 4250 3300	\$2.90 MS Unit Cost \$6.00 \$15.00	(x 1000) \$ 20 20 Cost/km (x 1000) \$ 26 \$ 50	(per Lane Kilometre)
Microsurfacing Semi-Urban: Upgrade to Urban - 2 Lift <i>Item</i> Asphalt Removal - Full Depth Earth Excavation Granular A Granular B Hot Mix	7 Width - m 4.25 5.5 4.5	600 150	<i>Factor</i> 2.2	m2 Unit m2 m3 t		7000 <i>Quantity</i> 4250 3300 1485 4950 937	\$2.90 MS Unit Cost \$6.00 \$15.00 \$10.00 \$7.00 \$135.00	(x 1000) \$ 20 20 Cost/km (x 1000) \$ 26 \$ 50 \$ 15 \$ 35 \$ 127	(per Lane Kilometre)
Microsurfacing Semi-Urban: Upgrade to Urban - 2 Lift <i>Item</i> Asphalt Removal - Full Depth Earth Excavation Granular A Granular B Hot Mix Curb and Gutter	7 Width - m 4.25 5.5 4.5 5.5	600 650 150 450	<i>Factor</i>	m2 Unit m2 m3 t t		7000 <i>Quantity</i> 4250 3300 1485 4950	\$2.90 MS Unit Cost \$6.00 \$15.00 \$10.00 \$7.00	(x 1000) \$ 20 20 Cost/km (x 1000) \$ 26 \$ 50 \$ 50 \$ 15 \$ 35 \$ 127 \$ 133.50	(per Lane Kilometre)
Microsurfacing Semi-Urban: Upgrade to Urban - 2 Lift <i>Item</i> Asphalt Removal - Full Depth Earth Excavation Granular A Granular B Hot Mix	7 Width - m 4.25 5.5 4.5 5.5	600 650 150 450	<i>Factor</i>	m2 Unit m2 m3 t t t t		7000 <i>Quantity</i> 4250 3300 1485 4950 937	\$2.90 MS Unit Cost \$6.00 \$15.00 \$10.00 \$7.00 \$135.00 \$133.50	(x 1000) \$ 20 20 20 20 20 20 20 20 20 20	
Microsurfacing Semi-Urban: Upgrade to Urban - 2 Lift <i>Item</i> Asphalt Removal - Full Depth Earth Excavation Granular A Granular B Hot Mix Curb and Gutter	7 Width - m 4.25 5.5 4.5 5.5	600 650 150 450	<i>Factor</i>	m2 Unit m2 m3 t t t t		7000 <i>Quantity</i> 4250 3300 1485 4950 937	\$2.90 MS Unit Cost \$6.00 \$15.00 \$10.00 \$7.00 \$135.00	(x 1000) \$ 20 20 Cost/km (x 1000) \$ 26 \$ 50 \$ 50 \$ 15 \$ 35 \$ 127 \$ 133.50	(per Lane Kilometre) (per Lane Kilometre)
Microsurfacing Semi-Urban: Upgrade to Urban - 2 Lift <i>Item</i> Asphalt Removal - Full Depth Earth Excavation Granular A Granular B Hot Mix Curb and Gutter Minor Items @ 25%	7 Width - m 4.25 5.5 4.5 5.5 4.25	mm 600 150 450 90	<i>Factor</i> 2.2 2.45	m2 Unit m2 m3 t t t t m	Correction	7000 <i>Quantity</i> 4250 3300 1485 4950 937 1000	\$2.90 MS Unit Cost \$6.00 \$15.00 \$10.00 \$7.00 \$135.00 \$133.50	(x 1000) \$ 20 20 20 20 20 20 20 20 20 20	
Microsurfacing Semi-Urban: Upgrade to Urban - 2 Lift Item Asphalt Removal - Full Depth Earth Excavation Granular A Granular A Granular B Hot Mix Curb and Gutter Minor Items @ 25% Rural: Full Excavation and Reconstru	7 Width - m 4.25 5.5 4.5 5.5 4.25 4.25	mm 600 150 450 90 700mm	Factor 2.2 2.45 grade raise -	m2 Unit m2 m3 t t t t m	Correction	7000 <i>Quantity</i> 4250 3300 1485 4950 937 1000 width)	\$2.90 MS Unit Cost \$6.00 \$15.00 \$10.00 \$7.00 \$135.00 \$133.50 Recon 2U	(x 1000) \$ 20 20 Cost/km (x 1000) \$ 26 \$ 50 \$ 50 \$ 15 \$ 35 \$ 127 \$ 133.50 \$ 127 \$ 133.50 \$ 63 447	
Microsurfacing Semi-Urban: Upgrade to Urban - 2 Lift <i>Item</i> Asphalt Removal - Full Depth Earth Excavation Granular A Granular B Hot Mix Curb and Gutter Minor Items @ 25%	7 Width - m 4.25 5.5 4.5 5.5 4.25	mm 600 150 450 90 700mm	<i>Factor</i> 2.2 2.45	m2 Unit m2 m3 t t t t m	Correction	7000 <i>Quantity</i> 4250 3300 1485 4950 937 1000	\$2.90 MS Unit Cost \$6.00 \$15.00 \$10.00 \$7.00 \$135.00 \$133.50	(x 1000) \$ 20 20 20 20 20 20 20 20 20 20	
Microsurfacing Semi-Urban: Upgrade to Urban - 2 Lift <i>Item</i> Asphalt Removal - Full Depth Earth Excavation Granular A Granular B Hot Mix Curb and Gutter Minor Items @ 25% Rural: Full Excavation and Reconstru	7 Width - m 4.25 5.5 4.5 5.5 4.25 4.25	mm 600 150 450 90 700mm Depth -	Factor 2.2 2.45 grade raise - Conversion	m2 Unit m2 m3 t t t t m	Correction	7000 <i>Quantity</i> 4250 3300 1485 4950 937 1000 width)	\$2.90 MS Unit Cost \$6.00 \$15.00 \$10.00 \$7.00 \$135.00 \$133.50 Recon 2U	(x 1000) \$ 20 20 Cost/km (x 1000) \$ 26 \$ 50 \$ 50 \$ 15 \$ 35 \$ 127 \$ 133.50 \$ 63 447 Cost/km	
Microsurfacing Semi-Urban: Upgrade to Urban - 2 Lift <i>Item</i> Asphalt Removal - Full Depth Earth Excavation Granular A Granular A Hot Mix Curb and Gutter Minor Items @ 25% Rural: Full Excavation and Reconstru <i>Item</i>	7 Width - m 4.25 5.5 4.5 5.5 4.25	mm 600 150 450 90 700mm Depth - mm	Factor 2.2 2.45 grade raise - Conversion	m2 Unit m2 m3 t t t t t m Gravel Unit	Correction	7000 <i>Quantity</i> 4250 3300 1485 4950 937 1000 width) <i>Quantity</i>	\$2.90 MS Unit Cost \$6.00 \$15.00 \$10.00 \$7.00 \$135.00 \$133.50 Recon 2U Unit Cost	(x 1000) \$ 20 20 Cost/km (x 1000) \$ 26 \$ 50 \$ 50 \$ 15 \$ 35 \$ 127 \$ 133.50 \$ 63 447 Cost/km (x 1000)	
Microsurfacing Semi-Urban: Upgrade to Urban - 2 Lift <i>Item</i> Asphalt Removal - Full Depth Earth Excavation Granular A Granular B Hot Mix Curb and Gutter Minor Items @ 25% Rural: Full Excavation and Reconstru <i>Item</i> Earth Excavation	7 Width - m 4.25 5.5 4.5 5.5 4.25 4.25	mm 600 150 450 90 700mm Depth - mm	Factor 2.2 2 2.45 grade raise - Conversion Factor	m2 Unit m2 m3 t t t t t t t t t t Unit	Correction	7000 <i>Quantity</i> 4250 3300 1485 4950 937 1000 width) <i>Quantity</i> 2250	\$2.90 MS Unit Cost \$6.00 \$15.00 \$10.00 \$135.00 \$133.50 Recon 2U Unit Cost \$15.00	(x 1000) \$ 20 20 Cost/km (x 1000) \$ 26 \$ 50 \$ 50 \$ 15 \$ 35 \$ 127 \$ 133.50 \$ 63 447 Cost/km (x 1000) Cost/km (x 1000)	
Microsurfacing Semi-Urban: Upgrade to Urban - 2 Lift <i>Item</i> Asphalt Removal - Full Depth Earth Excavation Granular A Granular A Hot Mix Curb and Gutter Minor Items @ 25% Rural: Full Excavation and Reconstru <i>Item</i>	7 Width - m 4.25 5.5 4.5 5.5 4.25	mm 600 150 450 90 	Factor 2.2 2.45 grade raise - Conversion	m2 Unit m2 m3 t t t t t m Gravel Unit	Correction	7000 <i>Quantity</i> 4250 3300 1485 4950 937 1000 width) <i>Quantity</i>	\$2.90 MS Unit Cost \$6.00 \$15.00 \$10.00 \$7.00 \$135.00 \$133.50 Recon 2U Unit Cost	(x 1000) \$ 20 20 Cost/km (x 1000) \$ 26 \$ 50 \$ 50 \$ 15 \$ 35 \$ 127 \$ 133.50 \$ 63 447 Cost/km (x 1000)	
Microsurfacing Semi-Urban: Upgrade to Urban - 2 Lift <i>Item</i> Asphalt Removal - Full Depth Earth Excavation Granular A Granular B Hot Mix Curb and Gutter Minor Items @ 25% Rural: Full Excavation and Reconstru <i>Item</i> Earth Excavation Granular A	7 Width - m 4.25 5.5 4.5 5.5 4.25 5.5 4.25 5.5 5.5 5 5 5 4 2 5 5 5 5 5 5 5 5 5 5 5 5 5 5	mm 600 150 450 90 	Factor 2.2 2 2.45 grade raise - Conversion Factor 2.2	m2 Unit m2 m3 t t t t m Gravel Unit Unit	Correction	7000 <i>Quantity</i> 4250 3300 1485 4950 937 1000 width) <i>Quantity</i> 2250 1320	\$2.90 MS Unit Cost \$6.00 \$15.00 \$10.00 \$135.00 \$133.50 Recon 2U Unit Cost \$15.00 \$15.00	(x 1000) \$ 20 20 Cost/km (x 1000) \$ 26 \$ 50 \$ 15 \$ 35 \$ 15 \$ 35 \$ 127 \$ 133.50 \$ 63 447 Cost/km (x 1000) \$ 63 447	
Microsurfacing Semi-Urban: Upgrade to Urban - 2 Lift <i>Item</i> Asphalt Removal - Full Depth Earth Excavation Granular A Granular B Hot Mix Curb and Gutter Minor Items @ 25% Rural: Full Excavation and Reconstru <i>Item</i> Earth Excavation Granular A	7 Width - m 4.25 5.5 4.5 5.5 4.25 5.5 4.25 5.5 5.5 5 5 5 4 2 5 5 5 5 5 5 5 5 5 5 5 5 5 5	mm 600 150 450 90 	Factor 2.2 2 2.45 grade raise - Conversion Factor 2.2	m2 Unit m2 m3 t t t t m Gravel Unit Unit	Correction	7000 <i>Quantity</i> 4250 3300 1485 4950 937 1000 width) <i>Quantity</i> 2250 1320	\$2.90 MS Unit Cost \$6.00 \$15.00 \$10.00 \$135.00 \$133.50 Recon 2U Unit Cost \$15.00 \$15.00	(x 1000) \$ 20 20 Cost/km (x 1000) \$ 26 \$ 50 \$ 15 \$ 35 \$ 15 \$ 35 \$ 127 \$ 133.50 \$ 63 447 Cost/km (x 1000) \$ 63 447	

Appendix B

PCI Distress Definitions

Flexible Pavements – Distress Descriptions

Loss of Coarse Aggregates: Pavement surface is breaking up into small pock-marks as coarse aggregate particles are lost from the surface.

Ravelling: progressive loss of pavement materials (coarse or fine aggregates, or both) from surface downward results in a pock-marked appearance.

Segregation: A construction-related deficiency resulting in areas of the pavement surface having comparatively coarser or finer texture than that of the surrounding surface; a non-uniform distribution of aggregate sizes through the mat.

Flushing: The presence of free asphalt cement on the pavement surface. Most likely to occur in the wheel tracks during hot weather.

Rippling: Regular transverse undulations in the surface of the pavement, consisting of closely spaced, alternate valleys and crests (Washboard Effect).

Shoving: Singular and multiple waves or humps located transversely or longitudinally on the pavement surface.

Wheel Track Rutting: Longitudinal depressions taking the form of a single or double rut in the wheel tracks after repeated load application. Wheel track rutting results from densification and permanent deformation under the load, combined with displacement of pavement materials. Deep ruts are often accompanied by longitudinal cracking in the wheel tracks.

Distortion: Any deviation (other than described for rippling, shoving, and rutting) of the pavement surface from its original shape. Generally, distortions result from settlement, slope failure, volume changes due to moisture changes or frost heaving, and from residual effects of frost heaving accumulating after each winter.

Distortion may take the form of dishing, bumps, dips (do not include the bumps associated with cupped or tented cracks), all of which give rise to pitch, roll, and jarring drop in a moving vehicle.

Longitudinal Wheel-Track Cracking: Cracks that follow a course approximately parallel to the centre line of the pavement and are situated at or near the centre of the wheel tracks.

Centreline Cracking: Crack(s) that run(s) along or near the road centre line.

Pavement Edge Cracking: Crack parallel to extending out from the pavement lane edge, and is either a fairly continuous "straight" crack or consists of crescent-shaped cracks in a wave forma-tion. On some thin asphalt surfaces, pavement edge cracking

progressively encroaches onto the outer wheel tracks through the middle of the lane, and may even progress to the centre line.

Transverse Cracking: Crack follows a course approximately at right angles to the pavement centre line. Full transverse cracks tend to be regularly spaced along the length of the road, while half transverse and partial transverse occur at shorter, intermediate distances.

Longitudinal Meander and Mid-lane Cracking: Crack, usually quite long, that wanders from edge to edge of the pavement, or crack that is usually straight and parallel to the centre line, at or near the middle of the lane. These types of cracks are usually single cracks, but occasionally secondary cracks do develop parallel to them.

Random / Map Cracking: Interconnected cracks forming a series of large polygons that resemble a map. The cracking appears to combine transverse and longitudinal cracks.

Alligator Crack: Cracks that form a network of polygon blocks resembling the skin of an alligator.

2.0 Surface-Treated Pavements – Distress Descriptions

Loss of Cover Aggregate: The whipping off of cover aggregate under traffic from a surface-treated pavement, leaving only the asphalt.

Streaking: Alternating lean and heavy lines of asphalt running parallel to the centerline of the road. Sometimes streaking also occurs at right angles to the centerline.

Flushing: Free Asphalt migrating upward to the pavement surface. Most likely to occur in the wheels tracks, especially during hot weather.

Potholes: Round of irregular shaped holes in pavement; can be unrelated to other surface defects or a direct result of other defects such as alligator cracking, frost boil, etc.

Pavement Edge Breaks: Edge breaking occurs with or without cracks.

Rippling: Regular transverse undulations in the pavement surface consisting of closely spaced alternate valleys and crests (washboard effect); unevenness of pavement surface caused by traffic action moving surface mat forward, backward or sideways; often accompanied by "flushing".

Wheel Track Rutting: Longitudinal depression left in the wheel tracks after repeated load application resulting from compaction and permanent deformation under load, and pavement materials shoving sideways. Deep ruts are often accompanied by longitudinal cracking in the wheel tracks.

Distortion: Any deviation of pavement surface from its original shape (other than described for rippling or rutting). Generally, these distortion result from settlement, slope

failure, and volume changes due to moisture and frost heaving accumulating after each winter. The resulting deformation may take the form of dishing, bumps, dips, tenting or stepping at cracks, all of which give rise to pitch, roll and jarring drop in a moving vehicle.

Longitudinal Cracking: Cracks follow a course approximately parallel to the direction of travel and are situated at or near the centre of the wheel tracks, centerline, mid-lane, etc.

Transverse Cracking: Crack follows a course approximately at right angles to the pavement centerline. Full width transverse cracks tend to be regularly spaced along the length of the road while half width transverse and part transverse cracks occur at shorter intermediate distances.

Pavement Edge Cracking: Crack is parallel to and within 300 mm of the pavement edge and is either a straight continuous crack or consists of crescent shaped cracks in a wave formation. Pavement edge cracking will progressively encroach into the outer wheel tracks through the middle of the pavement lane and may even progress right across the centerline.

Alligator Cracking: Cracks forming from a network of multi-sided (polygon) blacks resemble the skin of an alligator.